

# **CITY OF LOVINGTON**

# Americans with Disabilities Act

# **Transition Plan**



City of Lovington Lea County, New Mexico 214 South Love Street Lovington, NM 88260

**ADA Transition Plan** 

Adopted: 6-22-2015

#### UPDATED 3-25-2024

#### Mayor:

**Howard Roberts** 

#### **Commissioners:**

David Trujillo, Mayor Pro-Tem Scott Boldt Scott Gandy Lizabeth White

#### **City Manager:**

David Miranda

#### ADA Coordinator:

Crystal Ball, City Planning and Zoning Coordinator / Floodplain Manger 214 South Love Street Lovington. NM 88260 575-396-2884



### **TABLE OF CONTENTS**

Resolution of Public Input	pg. 4
Resolution of Adoption	pg. 5
Notice Under the ADA and contact info	pg. 6
Section I: Background	pg. 7
Section II: ADA Program	pg 8
Section III: Transition Plan	pg. 8
Section IV: Strategy	pg. 11
Section V: Funding	pg. 11
Section VI: Construction Projects Schedule	pg. 12
Appendix A: ADA Grievance Procedure	pg. 14
Appendix B: Project Tables	pg. 18
Appendix C: City District Maps	pg. 36
Appendix D: District Intersection Count	pg. 42
Appendix E: Ramp Construction Estimates Appendix	pg. 57
F: Roadway Classification and Project Map	pg. 60

## RESOLUTION OF THE CITY OF LOVINGTON LEA COUNTY, NEW MEXICO

### **RESOLUTION 2015-60**

### A RESOLUTION APPROVING THE PUBLISHING OF A CITYWIDE ADA TRANSITION PLAN AND OBTAIN PUBLIC INPUT

WHEREAS, the Americans with Disabilities Act (ADA) of 1990 is a Federal Civil Rights Legislation which mandates non-discrimination to persons with disabilities; and

WHEREAS, the adoption and implementation of an ADA Transition Plan is required for the City to be eligible for reimbursement from and application to State and Federal transportation grants; and


WHEREAS, the City has developed a draft Transition Plan by conducting and evaluation of the accessibility by persons with disabilities on its roads and highways, identified issues of accessibility that need to be addressed, and creating program, policy, and ordinance changes to make ADA improvements on the City's roads and highways; and

WHEREAS, a plan of this type requires public review and input for twenty-eight (28) days prior to adoption by the Lovington City Commission.

NOW, THEREFORE, BE IT RESOLVED that the City Commission directs the City Manager to:

- 1. Publish a public notice in the Lovington Leader informing the public that a draft is available for review and comments will be accepted at City Hall.
- 2. Publish a notice on the City website that a draft is available for review and comments will be accepted at City Hall.
- 3. Provide a public notice and copy of the plan at the Lovington Public Library.
- 4. Schedule a public hearing time during the July 6<sup>th</sup> and 20<sup>th</sup> regular City Commission meetings so that comments may be heard by the City Commission prior to adoption at the July 20<sup>th</sup>, 2015 meeting.

DONE THIS 22 <sup>ND</sup> DAY OF JUNE, 2015.	
NILL SCOTTY Gandy, Mayor	
ATTEST: SEAL	
Carol Ann Hogue, City Clerk	



## RESOLUTION OF THE CITY OF LOVINGTON LEA COUNTY, NEW MEXICO

### **RESOLUTION 2015-64**

### A RESOLUTION ADOPTING A CITYWIDE ADA TRANSITION PLAN

WHEREAS, the Americans with Disabilities Act (ADA) of 1990 is a Federal Civil Rights Legislation which mandates non-discrimination to persons with disabilities; and

WHEREAS, the adoption and implementation of an ADA Transition Plan is required for the City to be eligible for reimbursement from and application to State and Federal transportation grants; and

WHEREAS, the City believes that implementing an ADA Transition Plan will improve the quality of life and enjoyment of our community by our citizens and visitors; and

WHEREAS, the City has developed a Transition Plan by conducting an evaluation of the accessibility by persons

with disabilities on its roads and highways, identified issues of accessibility that need to be addressed, and creating program, policy, and ordinance changes to make ADA improvements on the City's roads and highways; and

WHEREAS, public review and input regarding this plan has been received by the Lovington City Commission.

NOW, THEREFORE, BE IT RESOLVED that the City Commission adopts the 2015 ADA Transition Plan for the City of Lovington and directs City staff to begin utilizing the strategies identified within the document.

DONE THIS 10<sup>TH</sup> DAY OF AUGUST, 2015.

WINDELOUTE A. Xb. la	
ATTEST:	
ATTEST: Carol Ann Hogue, City Clerk	





CITY OF LOVIGTON PO Box 1269 214 S Love Street Lovington, NM 88260 Office: (575) 396-2884 Fax: (575) 396-6328



### NOTICE UNDER THE AMERICANS WITH DISABILITIES ACT

In accordance with the requirements of Title II of the Americans with Disabilities Act of 1990 ("ADA"), The City of Lovington will not discriminate against qualified individuals with disabilities on the basis of disability in its service, programs, or activities.

**Employment:** The City of Lovington does not discriminate on basis of disability in its hiring or employment practices and complies with all regulations promulgated by the U.S. Equal Employment Opportunity Commission under Title I of the ADA.

**Effective Communication:** The City of Lovington will generally, upon request, provide appropriate aids and services leading to effective communication for qualified persons with disabilities so they can participate equally in the City of Lovington's programs, services, and activities, including qualified sign language interpreters, documents in Braille, and other ways of making information and communications accessible to people who have speech, hearing, or vision impairments.

**Modifications to Policies and Procedures:** The City of Lovington will make all reasonable modifications to policies and programs to ensure that people with disabilities have an equal opportunity to enjoy all of it programs, services, and activities. For example, individuals with service animals are welcome in City of Lovington offices, even where pets are generally prohibited.

Anyone who requires an auxiliary aid or service for effective communication, or a modification of policies or procedures to participate in a program, service, or activity of the City of Lovington, should contact the office of the City Clerk, Shannon Lester, 575-396-9305, <u>slester@lovington.org</u> or City Assistant Cassidy Carrasco, <u>ccarrasco@lovington.org</u> as soon as possible but no later than 48 hours before the scheduled event.

The ADA does not require the City of Lovington to take any action that would fundamentally alter the nature of its programs or services, or impose an undue financial or administrative burden.

**Complaints** that a program, services, or activity of the City of Lovington is not accessible to persons with disabilities should be directed to the ADA Coordinator, Crystal R Ball, CFM, CZO, 575-396-9301, <a href="mailto:cball@lovington.org">cball@lovington.org</a>.

The City of Lovington will not place a surcharge on a particular individual with a disability or any group of individuals with disabilities to cover the cost of proving auxiliary aids/services or reasonable modification of policy, such as retrieving items from locations that are open to the public but are not accessible to a persons who use wheelchairs.

#### AMERICAN WITH DISABILITIES ACT

#### **TRANSITION PLAN**

#### I. BACKGROUND

The American with Disabilities Act (ADA) of 1990 is a Federal Civil Rights Legislation which mandates non-discrimination to persons with disabilities. The ADA, Title II prohibits discrimination by public entities on the basis of disability. Therefore, it is important that the City of Lovington complies with all applicable laws and regulations, including those protecting persons with disabilities.

In order to accomplish this, the City of Lovington developed a Transition Plan by conducting a selfevaluation of the accessibility by persons with disabilities on its Roads and Highways; identifying issues of accessibility that need to be addressed; upgrading its program for improvement of those facilities and comply with ADA mandated standards. The City of Lovington will progressively remove physical barriers to accessibility when facilities adjacent to its Roads and Highways cannot ensure access to persons with disabilities.

Realizing that geometric, infrastructure and structural changes will take time and money to upgrade the existing facilities, the City of Lovington Transition Plan includes provisions to include specifications on all upcoming design projects, to comply with ADA requirements.

The ADA regulations further require the Transition Plan to contain the following elements:

- A list of physical barriers in the public entity's facilities that limit accessibility of its programs, services, or activities to individuals with disabilities;
- A detail description of the methods to be utilized to remove these barriers and make the facilities accessible;
- The schedule for taking the necessary steps to achieve compliance with Title II;
- The name of the official responsible for the plan's implementation;
- A schedule for providing ADA compliance pedestrian facilities, where pedestrian walkways cross the streets.

The City of Lovington currently references the NMDOT standards that conform to ADA laws. These standards are published under the NMDOT's Standard Drawings for Pedestrian Access Details for Curb Ramps, Types A through D; Median Curb Details, Pedestrian Islands, Driveways and Driveway Aprons, Stairway and Handrail requirements, Accessible Parking, Passenger loading bus stop and ramp requirements; all aided by a Detectable Warning Surface where applicable.

The City of Lovington routinely sends plans and specifications to the NMDOT and the Governor's Commission on Disability Office for review and approval prior to letting projects. This allows comments and corrections to be made to ensure all ADA requirements are being met to the best of the City's ability.

#### II. ADA PROGRAM

#### A. Responsible Official

A Disability Program Coordinator has been designated by the City of Lovington as the person responsible for the development and implementation of the City of Lovington ADA Transition Plan.

#### **B.** Internal Review

In June 2015, the City of Lovington conducted an inventory of the facilities along its Roads and Highways. The City of Lovington is committed to upgrade and implement ADA regulations. The City will annually review the City of Lovington fiscal allocation for ADA improvements to improve facilities that present physical barriers or to implement ADA regulations in new projects.

#### C. Self-Evaluation

As required by ADA legislation, the City of Lovington has conducted a self-evaluation survey of all facilities within its jurisdiction in June 2015; identifying any physical barriers to ensure their accessibility to persons with disabilities. An Action Plan was subsequently completed by the City of Lovington, listing specific upcoming projects and/or facilities modifications needed. The target dates by which the City of Lovington will make the necessary changes will be consistent to those projects listed in the STIP.

#### D. Public Input

The City of Lovington placed a copies of the Draft Transition Plan at City Hall, 214 S. Love Street, Lovington, NM 88260, the Public Library located at 119 S. Love Street, Lovington, NM 88260 and on the City website at www.lovington.org to be reviewed and receive comments from the public. The City conducted public hearings on July 6, 2015 and July 27, 2015 at the City Commission Chambers, 214 S. Love Street, Lovington, NM 88260 to solicit public input. Public notice of the Transition Plan being available for review and comments was posted in the Lovington Leader on June 18, 2015.

#### III. TRANSITION PLAN

#### A. Prioritization

The City of Lovington has the responsibility of identifying barriers and implementing a corrective program. The City of Lovington current inventory shows approximately 649 ramps that meet the current ADA requirements.

The City of Lovington has experienced limited funding and opted to prioritize upgrading of those existing Ramps according to a criterion set forth during the evaluation. This Criteria is as follows:

- 1. "High" priority
  - a. Funded Projects and projects to be funded within the next 5-10 years.
  - b. Intersections along Arterial roadways
  - c. Intersections near public facilities
    - i. Intersections within a 500' radius of schools / colleges / City Facilities / Apartment Complexes
- 2. "Medium" priority
  - a. Collector Roadways / high density residential area (note: we will not dothis currently)
- 3. "Low" priority
  - a. Low Priority Areas
    - i. No curb and gutter
    - ii. No sidewalk
    - iii. Low density residential areas

Additional criteria were utilized to identify the intersections and areas requiring improvement as specified in Appendix B – Project Tables. Projects were first classified as current principal arterial, minor arterial, and collectors, as well as additional future classifications as specified in the 2015 City of Lovington Comprehensive Plan. Projects were then given a high priority based on their access to public facilities. Medium designations were assigned to other collector roads and low designations were given to roadways that had no existing curb and gutter.

The median/low projects will be complete as money becomes available. The proposed funding and timeline for available funding is shown in the Construction Projects Schedule tables.

#### **B.** Facility Classification

Access to and utilization of the City of Lovington facilities by individuals with disabilities is frequently compromised by barriers described below. Barrier descriptions are not necessarily complete, but they represent the type of barriers identified by the City of Lovington during our site survey. In general, the City of Lovington Road and Highway system provide traveling routes in which local and the traveling public visit public buildings and other services. Sidewalks are the pedestrian travel way, and are frequently obstructed by protruding barriers. Therefore, pedestrian destination from transportation facilities is interrupted, and sometimes it is not accessible. Accessible Ramps are absent or do not meet the current requirements. The following facility classification was notorious during the City's field survey,

- 1. Parking Facilities and Street Parking lack accessible areas where a disabled person can merge into and out of the pedestrian facilities. Signage is missing or non-existing.
- 2. Stairs and Handrails do not meet the shape and height requirements. Visual warnings are not provided at tread nosing.

- 3. Fire Hydrants are often built within 36 inches from the back of the Curb and Gutter. If pedestrian facilities exist and comply with ADA regulations, often the presence of Fire Hydrants and other obstructions makes these facilities noncompliant.
- 4. Trees were found on the middle of the sidewalk. Prior to landscaping, pedestrian facilities were in compliance. Although landscaping projects provide beautification to the area, the tree planting location provided an obstruction to persons with disabilities.
- 5. Curb Drop Inlets were found at different intersection quadrants. Upgrading those facilities located where drop inlets were found; may require structural considerations and utility relocation that can only be determine in the future.
- 6. Street Median Refuge and/or Pedestrian Crossing Refuge Island have not been provided in the past and may be required; this may be determined as deemed necessary in the future.
- Utility Poles are often placed near intersection or within sidewalks on roadways with restricted right of way. Often the clearance from back of curb to the utility poles is less than 36 inches.

#### C. Inventory

Table 1, depicts the Total number of existing quadrants within each district and the priority count for --- Collector / Arterial / Public Facility Access.

COL District #	Number of Intersection Quadrants	High	Medium	Low
1	456	73	27	25
2	425	30	52	9
3	287	16	32	7
4	173	2	12	1
5	286	49	31	28

#### TABLE 1

#### D. Targeted Barrier Removal Projects

The top priority of the City's Transition Plan is to make the City's existing facilities accessible. All projects will have to comply with all applicable laws and regulations, including those protecting persons with disabilities.

When appropriate, the City of Lovington will replace existing facilities by reconstructing new ones, bringing them into compliance.

The City of Lovington is responsible for the City's Transition Plan within the Public Right-of-Way. Most of the problems within the Right-of-Way concern physical barriers that cannot be addressed through other options such as Policy Changes or alternative methods. Therefore, the Public Right-of-Way can only be made accessible via a realistic and fundable strategy for Curb and Gutter Modifications, Wheelchair Ramp construction and some sidewalk modifications.

#### IV. STRATEGY

The following strategy is recommended to assist the City of Lovington in meeting ADA requirements,

A. Annual Concrete Contract

The City of Lovington contracts for installation of new ramps on an annual basis, via its Maintenance Program utilizing the lowest received bid on Price Agreement Projects.

B. Sidewalk Repair / Replacement Policy

The City of Lovington has a Sidewalk Repair Policy that shares the cost to replace sidewalk and/or install new sidewalk and ADA ramps in front of residential houses. New subdivisions are required to construct sidewalk and ADA ramps at the time of initial construction.

C. Utilities

Whenever a utility relocation, construction or alteration occurs and there is removal of sidewalk, the City ensures that ADA requirements are implemented at the time of replacement.

D. City Infrastructure Project (Roadway / Drainage)

The City creates individual projects based on funding availability. When a street reconstruction project is underway, the City ensures that ADA ramps are installed at street intersections within the project area.

E. New Development and Substantial Improvements

The City of Lovington will permit new residential and commercial improvements and review plans for ADA compliance along with ensuring appropriate curb cuts are built to comply with ADA standards.

#### V. FUNDING

The City will commit, upon fund availability, funding for City of Lovington maintenance projects of its annual allocation, towards ADA compliance projects. In addition, developer impacts on the Public's Right-of-Way will be required to further enhance pedestrian facilities.

The assessment of the projects identified in Appendix B determined an overall estimated cost of \$8.23 million for the installation of ramps, sidewalks, curb and gutter. Table 2 provides a summary of the estimated costs.

#### TABLE 2

ESTIMATED TOTAL TRANSITION COST	\$ 13,489,139.37
Local High Priority	\$ 4,169,227.30
State Roadway High Priority	\$ 1,348,576.89
Local Medium Priority	\$ 4,146,997.22
Local Low Priority	\$ 3,824,337.96

Table 3 provides a summary of projects identified by district by priority as well as estimated costs for State managed roadways.

	Local High	State Managed	Local Medium	Local Low	Total by
District	Priority	High Priority	Priority	Priority	District
1	\$2,194,989.81	\$420,974.48	\$896,379.97	\$872,766.35	\$4,385,110.60
2	\$371,408.98	\$91,313.91	\$991,618.41	\$-	\$1,454,341.31
3	\$273,786.47	\$161,624.22	\$597 <i>,</i> 667.28	\$-	\$1,033,077.97
4	\$-	\$102,710.62	\$303 <i>,</i> 305.55	\$-	\$406,016.17
5	\$1,329,042.04	\$571,953.66	\$1,358,026.01	\$2,951,571.61	\$6,210,593.31
Total by Priority	\$4,169,227.30	\$1,348,576.89	\$4,146,997.22	\$3,824,337.96	

#### TABLE 3

Current Fiscal Year 2015 – 2016 revenue projections for the street fund are estimated at \$315,000. A portion of these funds can be utilized for these improvements in addition to other street maintenance and repair. As previously specified, the costs for ADA improvements will be factored in to each major roadway construction project in the future. It is expected that roadways designated as "State Managed" will be brought in to full compliance with ADA requirements and NMDOT will be held to the same standard as the City of Lovington.

#### VI. CONSTRUCTION PROJECTS SCHEDULE

Table 4 lists those NMDOT funded projects that will be considered to increase the ADA compliance within the City.

#### TABLE 4

CN	Temini		Funding Source							
		FY LGRF GRIP II S								
	No projects on NM	1DOT 5 y	ear Plan for wor	k within City Limits						

Table 5 lists those City of Lovington projects as listed on the ICIP Plan that will be considered to increase the ADA compliance within the City.

			Duel	+		1
DROJECT	E altra		-	ect year / Proje		
PROJECT	Funding Source	Year / \$	Year / \$	Year / \$	Year / \$	Completed Y / N
North Commercial Street	CDBG/Local	2015-2018				Yes
(Ave D to Hwy 18/82)		\$2.1 M				
N 17 <sup>th</sup> Street	CDBG/Local	2019				Yes
(Ave D to Jefferson Ave)	0000,2000	\$2.25M				105
Chaparral Park	Local	2017				Yes
Playground	Local	\$200K				103
Chaparral Splash Pad	Local	2016	Updated			Yes
	Local	\$200K	2023 \$80K			103
Lovington Downtown Trail	RTP/Local	y200K	2023 9001		2030 \$1.5M	No
Central Plaza	Local	2019				Yes
(Central Ave / Main to		\$215K				
Love)						
Central Plaza	LGRF/TAP/Local	2016		2025		Design only
(Washington / Main to		\$89K		\$750K		completed
Love)		çoon		<i>ç, s</i> o n		completed
Central Plaza	Local/NMMS	2017				Yes
(pocket Park)		\$500K				
Chaparral Park	Local/RTP	2025				No
Amphitheater/Shelters	LOCALITY	\$800K				NO
,	Local	ŞOUUK			2030	No
Lovington Sports Complex	Local				2030 \$1.5M	No
Lea Theater	Local/	2017	2023	2024		In progress
Rehabilitation	NMED/NMMS	\$1.5M	\$450K	\$400K		
E Ave R (maintenance)	Local / TPF	2023	2025			RR crossing and
(Commercial to Main)		\$200K	800K			gutter at
						Commercial have
						been completed
Adams Ave (Main to Love)	Local/LGRF/TPF	2028				No
		\$750K				
Washinton Ave (Love to	Local	2018	2025	2027		South side ADA
East)		\$400K	Design	Construction		improvements
(north side and Love to			\$90K	\$1M		County Judicial
Commercial south side						Building, completed
East to Commercial)						
Central Ave	Local/	2023				
(Main to 9 <sup>th</sup> St)	TPR/MAP/	\$				
	CDBG					
W Jackson Ave ADA	Local/	2023	2024/2025			Design completed
sidewalk, ramp and road	MAP/TPF	\$85K	\$1.5M			2023
improvments (9 <sup>th</sup> to 17 <sup>th</sup> )						
2 <sup>nd</sup> Street ADA sidewalk,	Local/CDBG	2024	2025			
ramp and road		\$750K	\$150K			
improvements (Ave D to						
Central)						
9 <sup>th</sup> Street ADA sidewalk,	Local/MAP/	2023/2024	2025/2026			Desing is in progress
ramp & road	TPF	\$143K	\$2.5M			5 F - 6 - 66
improvements (Ave D to						
Ave K)						
	1		1	1	I	

Appendix A

**ADA Grievance Procedure** 

#### **ADA Grievance Procedures**

#### Introduction

The ADA states that a public entity is required to apprise the public of the protections against discrimination afforded to them by Title II of the ADA, including information about how Title II requirements apply to its particular programs, services and activities [28 C.F.R. § 35.106]. A public entity also is required to provide an opportunity for interested persons, including individuals with disabilities or organizations representing individuals with disabilities, to participate in the development of policies and procedures that affect the implementation of an ADA transition plan by submitting comments and making specific recommendations.

A public entity that employs 50 or more persons is required by the ADA to adopt and publish grievance procedures providing for prompt and equitable resolution of complaints or grievances alleging any action that would be prohibited by Title II of the ADA. The City's grievance procedure is described below. Any person with a disability or any parent or guardian who represents a minor person with a disability, who believes that they have been the subject of disability-related discrimination on the basis of the denial of access to facilities, programs or services, may file a grievance or complaint.

#### **Grievance Procedures and Instructions**

#### Step 1: File a Grievance Form

The complainant should fill out the ADA Complaint / Grievance Form shown below, giving all of the information requested. The ADA Complaint / Grievance Form should be filed in writing with the ADA Program Access Coordinator within 60 days of the alleged disability-related discrimination. Upon request, reasonable accommodations will be provided in completing the form, or alternative formats of the form will be provided. The ADA Complaint / Grievance Procedure and Form may be obtained from and sent to the City of Lovington, ADA Coordinator, 214 South Love Street, Lovington, NM 88260, Telephone: (575) 396-2884, Fax: (575) 396-6328, E-mail: planner@lovington.org.

#### Step 2: An Investigation is Conducted

A notice of receipt shall be mailed to the complainant by registered mail within five days of the receipt of the complaint or grievance, and the ADA Coordinator or another authorized representative shall begin an investigation into the merits of the complaint within 60 days. If necessary, the ADA Program or another authorized representative may contact the complainant directly to obtain additional facts or documentation relevant to the grievance. If the complainant alleges misconduct on the part of the ADA Coordinator, another authorized representative may be appointed by the City Manager to undertake the investigation if the allegations can be substantiated. If the complainant does not wish to be contacted personally, he/she should indicate it on the ADA Complaint / Grievance Form.

After the grievance is received, the complaint shall be brought before the ADA Oversight Committee, chaired by the ADA Coordinator.

#### Step 3: A Written Decision is Prepared and Forwarded to the Complainant

The ADA Program Access Coordinator shall prepare a written decision, after full consideration of the grievance merits, no later than 75 days following the receipt of the grievance. If the complaint alleges

misconduct on the part of the ADA Program Access Coordinator, another authorized representative may be appointed by the City Engineer to prepare the written decision if the allegations can be substantiated. A copy of the written decision shall be mailed to the complainant by registered mail no later than five days after preparation of the written decision.

#### Step 4: A Complainant May Appeal the Decision

If the complainant is dissatisfied with the written decision, the complainant may file a written appeal with the City Engineer no later than 30 days from the date that the decision was mailed. The appeal must contain a statement of the reasons why the complainant is dissatisfied with the written decision, and must be signed by the complainant, or by someone authorized to sign on the complainant's behalf. A notice of receipt shall be mailed to the complainant by registered mail within five days of the receipt of the appeal reviewers, consisting of the ADA Coordinator the Public Works Director and other members of the ADA Oversight Committee, shall act upon the appeal no later than 60 days after receipt, and a copy of the appeal reviewers' written decision shall be mailed to the complainant by registered mail no later than five days after preparation of the decision. The decision of the appeal reviewer shall be final.

The ADA Coordinator, the Public Works Director and other members of the ADA Oversight Committee shall maintain the confidentiality of all files and records relating to grievances filed, unless disclosure is authorized or required by law. Any retaliation, coercion, intimidation, threat, interference or harassment for the filing of a grievance, or used to restrain a complainant from filing, is prohibited and should be reported immediately to the ADA Coordinator or other members of the Oversight Committee depending on the case.

City of Lovington ADA Complaint / Grievance	ce F	Form						
Complainant:				Person	Prep	aring	Complaint	(if
different from Complainant):						Relat	ionship	to
Complainant (if different from Complainant):				_				
Street Address & Apt. No.:								
City:		State:		_Zip:				
Phone: ()	)	E-mail:						
Please provide a complete description of the	ie s	specific complair	nt or griev	ance:				
Please specify any location(s) related to the	со	omplaint or griev	ance (if ap	pplicable	):			
Please state what you think should be done	to	resolve the com	nplaint or (	grievanc	e:			
<ul> <li>Please attach additional pages as needed.</li> <li>Please do not contact me personally.</li> </ul>	J.							
Signature:			Date:					
Return to: City of Lovington, ADA Coordinate								

Upon request, reasonable accommodation will be provided in completing this form, or copies of the form will be provided in alternative formats. Contact the ADA Coordinator at the address listed above, via telephone: (575) 396–2884, Fax: (575) 396–6328, E-mail: planner@lovington.org.

Appendix B

**Project Tables** 

ROADWAY: AVENUE D (STATE HIGHWAY) CLASSIFICATION: PRINCIPAL ARTERIAL											
MODIFICATION SIDEWALK CURB/GUTTER											
<b>INTERSECTION 1</b>	<b>INTERSECTION 2</b>	STREET SIDE	NEEDED	RAMP COST	COST		COST	TOTAL COST	DISTRICT	PRIORITY	
9th	11th	North	R, S	\$ 7,299.50	\$ 73,512.61	\$		\$ 80,812.11	3	High	
11th	17th	North	R, S	\$ 14,599.01	\$ 73,512.61	\$		\$ 88,111.62	4	High	
9th	11th	South	R, S	\$ 7,299.50	\$ 73,512.61	\$		\$ 80,812.11	3	High	
11th	17th	South	R, S	\$ 14,599.01	\$	\$		\$ 14,599.01	4	High	

SUBTOTAL FOR ROADWAY: \$264,334.85

ROADWAY: CENTRAL AVENUE CLASSIFICATION: COLLECTOR											
			MODIFICATION		SIDEWALK	CURB/GUTTER					
<b>INTERSECTION 1</b>	<b>INTERSECTION 2</b>		NEEDED	RAMP COST	COST	COST	TOTAL COST		PRIORITY		
Commercial	Chaves	North	R, S	\$ 14,599.01	\$ 17,853.06	\$	\$ 32,452.07	1	High		
Chaves	Eddy	North	R, S	\$ 14,599.01	\$ 17,853.06	\$	\$ 32,452.07	1	Medium		
Eddy	East	North	R, S	\$ 14,599.01	\$ 17,853.06	\$	\$ 32,452.07	1	Medium		
East	Love	North	N/A	\$	\$	\$	\$ 0.00	1	N/A		
Love	Main	North	N/A	\$	\$	\$	\$ 0.00	1	N/A		
Main	1st	North	S	\$	\$ 17,853.06	\$	\$ 17,853.06	2	High		
1st	2nd	North	R, S	\$7,299.50	\$ 17,853.06	\$	\$ 25,152.57	2	Medium		
2nd	3rd	North	R, S	\$7,299.50	\$ 6,301.08	\$	\$ 13,600.58	2	Medium		
3rd	4th	North	R, S	\$ 14,599.01	\$ 6,301.08	\$	\$ 20,900.09	2	Medium		
4th	5th	North	R, S	\$ 14,599.01	\$ 17,853.06	\$	\$ 32,452.07	2	Medium		
5th	6th	North	R, S	\$ 14,599.01	\$ 17,853.06	\$	\$ 32,452.07	2	Medium		
6th	7th	North	R, S	\$ 14,599.01	\$ 17,853.06	\$	\$ 32,452.07	2	Medium		
7th	8th	North	R, S	\$ 14,599.01	\$ 17,853.06	\$	\$ 32,452.07	3	Medium		
8th	9th	North	S	\$	\$ 17,853.06	\$	\$ 17,853.06	3	Medium		
Commercial	Chaves	South	R, S	\$ 14,599.01	\$ 17,853.06	\$	\$ 32,452.07	1	High		
Chaves	Eddy	South	R, S	\$ 14,599.01	\$ 17,853.06	\$	\$ 32,452.07	1	Medium		
Eddy	East	South	R, S	\$ 14,599.01	\$ 17,853.06	\$	\$ 32,452.07	1	Medium		
East	Love	South	S	\$	\$ 6,301.08	\$	\$ 6,301.08	1	Medium		
Love	Main	South	N/A	\$	\$	\$	\$ 0.00	1	N/A		
Main	1st	South	S	\$	\$ 17,853.06	\$	\$ 17,853.06	2	Medium		
1st	2nd	South	R, S	\$7,299.50	\$ 17,853.06	\$	\$ 25,152.57	2	Medium		
2nd	3rd	South	R, S	\$7,299.50	\$ 6,301.08	\$	\$ 13,600.58	2	Medium		
3rd	4th	South	R, S	\$ 14,599.01	\$ 17,853.06	\$	\$ 32,452.07	2	Medium		
4th	5th	South	R, S	\$ 14,599.01	\$ 17,853.06	\$	\$ 32,452.07	2	Medium		
5th	6th	South	R, S	\$ 14,599.01	\$ 17,853.06	\$	\$ 32,452.07	2	Medium		
6th	7th	South	R, S	\$ 14,599.01	\$ 17,853.06	\$	\$ 32,452.07	2	Medium		
7th	8th	South	R, S	\$ 14,599.01	\$ 17,853.06	\$	\$ 32,452.07	3	Medium		
8th	9th	South	S	\$	\$ 17,853.06	\$	\$ 17,853.06	3	Medium		

SUBTOTAL FOR ROADWAY: \$662,900.76

	ROADWAY: JACKSON AVENUE CLASSIFICATION: COLLECTOR											
	INTERSECTION 2		MODIFICATION NEEDED	RAMP COST	SIDEWALK COST	CUR	B/GUTTER COST	TOTAL COST		PRIORITY		
Love	Main	North	R, S	\$7,299.50	\$17,853.06	\$		\$ 25,152.57	1	High		
Main	1st	North	R, S	\$7,299.50	\$17,853.06	\$		\$ 25,152.57	2	High		
1st	2nd	North	R, S	\$7,299.50	\$17,853.06	\$		\$ 25,152.57	2	Medium		
2nd	3rd	North	R, S	\$7,299.50	\$17,853.06	\$		\$ 25,152.57	2	Medium		
3rd	4th	North	R, S	\$ 14,599.01	\$17,853.06	\$		\$ 32,452.07	2	High		
4th	5th	North	R, S	\$ 14,599.01	\$17,853.06	\$		\$ 32,452.07	2	High		
5th	6th	North	R, S	\$ 14,599.01	\$ 7,876.35	\$		\$ 22,475.36	2	High		
6th	9th	North	S	\$	\$37 <i>,</i> 806.48	\$		\$ 37,806.48	3	High		
Love	Main	South	R, S	\$7,299.50	\$17,853.06	\$		\$ 25,152.57	1	High		
Main	1st	South	S	\$	\$17,853.06	\$		\$ 17,853.06	2	Medium		
1st	2nd	South	R, S	\$7,299.50	\$17,853.06	\$		\$ 25,152.57	2	Medium		
2nd	3rd	South	R, S	\$7,299.50	\$17,853.06	\$		\$ 25,152.57	2	Medium		
3rd	5th	South	R, S	\$ 14,599.01	\$17,853.06	\$		\$ 32,452.07	2	High		
5th	7th	South	R, S	\$ 14,599.01	\$17 <i>,</i> 853.06	\$		\$ 32,452.07	2	High		
7th	9th	South	S	\$	\$23,629.05	\$		\$ 23,629.05	3	High		

SUBTOTAL FOR ROADWAY: \$407,640.19

	ROADWAY: JEFFERSON AVENUE CLASSIFICATION: COLLECTOR											
			MODIFICATION		SIDEWALK		/GUTTER					
INTERSECTION 1	INTERSECTION 2	STREET SIDE	NEEDED	RAMP COST	COST	0	COST	TOTAL COST		PRIORITY		
9th	11th	North	S	\$	\$ 33,080.67	\$		\$ 33 <i>,</i> 080.67	3	High		
11th	13th	North	R, S	\$ 7,299.50	\$ 33,080.67	\$		\$ 40,380.18	4	Medium		
9th	17th	South	R, S	\$ 7,299.50	\$134,423.06	\$		\$ 141,722.56	4	Medium		

SUBTOTAL FOR ROADWAY: \$215,183.41

			-	DADWAY: POLE SSIFICATION: C	-				
			MODIFICATION		SIDEWALK	CURB/GUTTER			
<b>INTERSECTION 1</b>	INTERSECTION 2		NEEDED	RAMP COST	COST	COST	TOTAL COST		PRIORITY
Love	Main	North	R, S	\$ 14,599.01	\$ 10,567.20	\$	\$ 25,166.21	1	High
Main	1st	North	R, S	\$ 14,599.01	\$ 10,567.20	\$	\$ 25,166.21	1	High
1st	2nd	North	R, S	\$ 14,599.01	\$ 10,567.20	\$	\$ 25,166.21	1	Medium
9th	11th	North	R	\$ 14,599.01	\$	\$	\$ 14,599.01	4	Medium
11th	13th	North	R	\$ 14,599.01	\$	\$	\$ 14,599.01	4	Medium
13th	Aspen	North	R	\$ 14,599.01	\$	\$	\$ 14,599.01	4	Medium
Aspen	Birch	North	R	\$ 14,599.01	\$	\$	\$ 14,599.01	4	Medium
Birch	17th	North	R	\$ 14,599.01	\$	\$	\$ 14,599.01	4	Medium
Love	Main	South	R, S	\$ 14,599.01	\$ 17,853.06	\$	\$ 32,452.07	1	High
Main	1st	South	R, S	\$ 14,599.01	\$ 17,853.06	\$	\$ 32,452.07	2	High
1st	2nd	South	R, S	\$ 14,599.01	\$ 17,853.06	\$	\$ 32,452.07	2	Medium
2nd	4th	South	R, S	\$ 14,599.01	\$ 34,130.85	\$	\$ 48,729.86	2	Medium
4th	6th	South	R, S	\$7,299.50	\$ 34,130.85	\$	\$ 41,430.36	2	Medium
8th	9th	South	R, S	\$7,299.50	\$ 34,130.85	\$	\$ 41,430.36	3	Medium
9th	11th	South	R	\$ 14,599.01	\$ 16,540.34	\$	\$ 31,139.34	3	Medium
11th	14th	South	R	\$ 14,599.01	\$ 4,410.76	\$	\$ 19,009.76	4	Medium
14th	16th	South	R	\$ 14,599.01	\$	\$	\$ 14,599.01	4	Medium
16th	17th	South	R	\$ 14,599.01	\$	\$	\$ 14,599.01	4	Medium
Love	Main	North	R, S	\$ 14,599.01	\$ 10,567.20	\$	\$ 25,166.21	1	High
Main	1st	North	R, S	\$ 14,599.01	\$ 10,567.20	\$	\$ 25,166.21	1	High
1st	2nd	North	R, S	\$ 14,599.01	\$ 10,567.20	\$	\$ 25,166.21	1	Medium

SUBTOTAL FOR ROADWAY: \$456,787.57

			R	DADWAY: LOV	E STREET					
			CLA	SSIFICATION: C	COLLECTOR					
			MODIFICATION		SIDEWALK	CURB/GUTT	FR			
<b>INTERSECTION 1</b>	INTERSECTION 2		NEEDED	RAMP COST	COST	COST		TOTAL COST		PRIORITY
Main	Polk	West	R, S	\$ 14,599.01	\$ 89,265.31			\$ 103,864.32	1	High
Polk	Tyler	West	R, S	\$ 14,599.01	\$ 16,802.88	\$		\$ 31,401.89	1	High
Tyler	Harrison	West	R, S	\$ 14,599.01	\$ 17,853.06	\$		\$ 32,452.07	1	High
Harrison	Van Buren	West	R, S	\$ 14,599.01	\$ 17,853.06	\$		\$ 32,452.07	1	Medium
Van Buren	Jackson	West	R, S	\$ 14,599.01	\$ 17,853.06	\$		\$ 32,452.07	1	Medium
Jackson	Monroe	West	R, S	\$ 14,599.01	\$ 17,853.06	\$		\$ 32,452.07	1	Medium
Monroe	Madison	West	R, S	\$ 14,599.01	\$ 17,853.06	\$		\$ 32,452.07	1	Medium
Madison	Jefferson	West	R, S	\$ 14,599.01	\$ 17,853.06	\$		\$ 32,452.07	1	Medium
Jefferson	Adams	West	R, S	\$ 14,599.01	\$ 17,853.06	\$		\$ 32,452.07	1	Medium
Adams	Washington	West	R,S	\$7,299.50	\$ 17,853.06	\$		\$ 25,152.57	1	High
Central	Avenue A	West	R	\$7,299.50	\$	\$		\$ 7,299.50	1	High
Avenue A	Avenue B	West	R, S	\$ 14,599.01	\$ 17,853.06	\$		\$ 32,452.07	1	High
Avenue B	Avenue C	West	R, S	\$ 14,599.01	\$ 17,853.06	\$		\$ 32,452.07	1	High
Avenue C	Avenue D	West	R, S	\$ 14,599.01	\$ 17,853.06	\$		\$ 32,452.07	1	High
Avenue D	Avenue E	West	S	\$	\$ 17,853.06	\$		\$ 17,853.06	1	High
Avenue E	Avenue F	West	R, S	\$ 14,599.01	\$ 17,853.06	\$		\$ 32,452.07	1	High
Avenue F	Avenue G	West	R, S	\$ 14,599.01	\$ 17,853.06	\$		\$ 32,452.07	1	High
Avenue G	Avenue H	West	R, S	\$ 14,599.01	\$ 17,853.06	\$		\$ 32,452.07	1	High
Avenue H	Avenue I	West	R, S	\$ 14,599.01	\$ 17,853.06	\$		\$ 32,452.07	1	Medium
Avenue I	Avenue J	West	R, S	\$ 14,599.01	\$ 17,853.06	\$		\$ 32,452.07	1	Medium
Avenue J	Avenue K	West	R, S	\$ 14,599.01	\$ 17,853.06	\$		\$ 32,452.07	1	Medium
Avenue K	Avenue L	West	R, S	\$ 14,599.01	\$ 17,853.06	\$		\$ 32,452.07	5	Medium
Avenue L	Avenue M	West	R, S	\$ 14,599.01	\$ 17,853.06	\$		\$ 32,452.07	5	Medium
Avenue M	Avenue N	West	R, S	\$ 14,599.01	\$ 17,853.06	\$		\$ 32,452.07	5	Medium
Avenue N	Avenue O	West	R, S	\$ 14,599.01	\$ 17,853.06	\$		\$ 32,452.07	5	Medium
Avenue O	Avenue P	West	R, S	\$ 14,599.01	\$ 17,853.06	\$		\$ 32,452.07	5	Medium
Avenue P	Avenue Q	West	R, S	\$ 14,599.01	\$ 27,567.23	\$		\$ 42,166.24	5	Medium
Main	Birch	East	R, S	\$ 14,599.01	\$ 56,709.73	\$		\$ 71,308.73	1	High

(Continued on next page)

			ROADWA	AY: LOVE STREE	ET (CONTINUEI	)			
			MODIFICATION		SIDEWALK	CURB/GUTTER			
<b>INTERSECTION 1</b>	<b>INTERSECTION 2</b>	STREET SIDE	NEEDED	RAMP COST	COST	COST	TOTAL COST		PRIORITY
Birch	Aspen	East	R, S	\$ 14,599.01	\$ 7,876.35	\$	\$ 22,475.36	1	High
Aspen	Polk	East	R, S	\$ 14,599.01	\$ 20,478.51	\$	\$ 35,077.52	1	Medium
Polk	Van Buren	East	R, S	\$ 14,599.01	\$ 56,184.64	\$	\$ 70,783.64	1	Medium
Van Buren	Jackson	East	R, S	\$ 14,599.01	\$ 17,853.06	\$	\$ 32,452.07	1	Medium
Jackson	Monroe	East	R, S	\$ 14,599.01	\$ 17,853.06	\$	\$ 32,452.07	1	Medium
Monroe	Madison	East	R, S	\$ 14,599.01	\$ 17,853.06	\$	\$ 32,452.07	1	Medium
Madison	Jefferson	East	R, S	\$ 14,599.01	\$ 17,853.06	\$	\$ 32,452.07	1	Medium
Jefferson	Adams	East	R, S	\$ 14,599.01	\$ 17,853.06	\$	\$ 32,452.07	1	Medium
Adams	Washington	East	R, S	\$7,299.50	\$ 17,853.06	\$	\$ 25,152.57	1	Medium
Central	Avenue A	East	R	\$7,299.50	\$	\$	\$ 7,299.50	1	High
Avenue A	Avenue B	East	R, S	\$ 14,599.01	\$ 17,853.06	\$	\$ 32,452.07	1	High
Avenue B	Avenue C	East	R, S	\$ 14,599.01	\$ 17,853.06	\$	\$ 32,452.07	1	High
Avenue C	Avenue D	East	R, S	\$ 14,599.01	\$ 17,853.06	\$	\$ 32,452.07	1	High
Avenue D	Avenue E	East	S	\$	\$ 17,853.06	\$	\$ 17,853.06	1	High
Avenue E	Avenue F	East	R, S	\$ 14,599.01	\$ 17,853.06	\$	\$ 32,452.07	1	High
Avenue F	Avenue G	East	R, S	\$ 14,599.01	\$ 17,853.06	\$	\$ 32,452.07	1	High
Avenue G	Avenue H	East	R, S	\$ 14,599.01	\$ 17,853.06	\$	\$ 32,452.07	1	High
Avenue H	Avenue I	East	R, S	\$ 14,599.01	\$ 17,853.06	\$	\$ 32,452.07	1	Medium
Avenue I	Avenue J	East	R, S	\$ 14,599.01	\$ 17,853.06	\$	\$ 32,452.07	1	Medium
Avenue J	Avenue K	East	R, S	\$ 14,599.01	\$ 17,853.06	\$	\$ 32,452.07	1	Medium
Avenue K	Avenue L	East	R, S	\$ 14,599.01	\$ 17,853.06	\$	\$ 32,452.07	5	Medium
Avenue L	Avenue M	East	R, S	\$ 14,599.01	\$ 17,853.06	\$	\$ 32,452.07	5	Medium
Avenue M	Avenue N	East	R, S	\$ 14,599.01	\$ 17,853.06	\$	\$ 32,452.07	5	Medium
Avenue N	Avenue O	East	R, S	\$ 14,599.01	\$ 17,853.06	\$	\$ 32,452.07	5	Medium
Avenue O	Avenue P	East	R, S	\$ 14,599.01	\$ 17,853.06	\$	\$ 32,452.07	5	Medium
Avenue P	Avenue Q	East	R, S	\$ 14,599.01	\$ 17,853.06	\$	\$ 32,452.07	5	Medium
Avenue P	Avenue R	East	R, S	\$ 14,599.01	\$ 17,853.06	\$	\$ 32,452.07	5	Medium

SUBTOTAL FOR ROADWAY: \$1,840,674.87

			R	OADWAY: 2ND	STREET					
			CLA	SSIFICATION: C	OLLECTOR					
			MODIFICATION		SIDEWALK	CURB/GUT	TFR			
INTERSECTION 1	INTERSECTION 2		NEEDED	RAMP COST	COST	COST	I EIX	TOTAL COST		PRIORITY
Gum	Pecan	West	R, S	\$ 14,599.01	\$69,311.89			\$ 83,910.90	5	High
Pecan	Polk	West	R, S	\$ 14,599.01	\$86,114.77	\$		\$ 100,713.78	5	High
Polk	Tyler	West	R, S	\$ 14,599.01	\$16,802.88	\$		\$ 31,401.89	2	Medium
Tyler	Harrison	West	R, S	\$ 14,599.01	\$16,802.88	\$		\$ 31,401.89	2	Medium
Harrison	Van Buren	West	R, S	\$ 14,599.01	\$16,802.88	\$		\$ 31,401.89	2	Medium
Van Buren	Jackson	West	R, S	\$7,299.50	\$17,853.06	\$		\$ 25,152.57	2	Medium
Avenue D	Avenue E	West	R, S	\$7,299.50	\$17,853.06	\$		\$ 25,152.57	2	Medium
Avenue E	Avenue F	West	R, S	\$ 14,599.01	\$17,853.06	\$		\$ 32,452.07	2	Medium
Avenue F	Avenue G	West	R, S	\$ 14,599.01	\$17,853.06	\$		\$ 32,452.07	2	Medium
Avenue G	Avenue H	West	R, S	\$ 14,599.01	\$17,853.06	\$		\$ 32,452.07	5	High
Avenue H	Avenue I	West	R, S	\$ 14,599.01	\$17,853.06	\$		\$ 32,452.07	5	High
Avenue I	Avenue J	West	R, S	\$ 14,599.01	\$17,853.06	\$		\$ 32 <i>,</i> 452.07	5	High
Avenue J	Avenue K	West	R, S	\$ 14,599.01	\$17,853.06	\$		\$ 32 <i>,</i> 452.07	5	High
Avenue K	Avenue L	West	R, S	\$ 14,599.01	\$17,853.06	\$		\$ 32 <i>,</i> 452.07	5	Medium
Avenue L	Avenue M	West	R, S	\$ 14,599.01	\$17,853.06	\$		\$ 32 <i>,</i> 452.07	5	Medium
Avenue M	Avenue N	West	R, S	\$ 14,599.01	\$17,853.06	\$		\$ 32,452.07	5	High
Avenue N	Avenue O	West	R, S	\$ 14,599.01	\$20,215.97	\$		\$ 34,814.97	5	High
Avenue O	Avenue P	West	R, S	\$ 14,599.01	\$17,853.06	\$		\$ 32,452.07	5	High
Avenue P	Avenue Q	West	R, S	\$ 14,599.01	\$17,853.06	\$		\$ 32,452.07	5	High
Avenue Q	Brian Urlacher	West	R, S	\$ 14,599.01	\$17,853.06	\$		\$ 32,452.07	5	Medium
Gum	Birch	East	R, S	\$ 14,599.01	\$117 <i>,</i> 882.72	\$		\$ 132,481.73	1	High
Birch	Polk	East	R, S	\$ 14,599.01	\$37,806.48	\$		\$ 52 <i>,</i> 405.49	1	Medium
Polk	Harrison	East	R, S	\$ 14,599.01	\$35,443.58	\$		\$ 50,042.59	2	Medium
Harrison	Van Buren	East	R, S	\$ 14,599.01	\$17,853.06	\$		\$ 32,452.07	2	Medium
Van Buren	Jackson	East	R, S	\$7 <i>,</i> 299.50	\$17,853.06	\$		\$ 25,152.57	2	Medium
Avenue D	Avenue E	East	R, S	\$7,299.50	\$17,853.06	\$		\$ 25,152.57	2	Medium
Avenue E	Avenue F	East	R, S	\$ 14,599.01	\$17,853.06	\$		\$ 32,452.07	2	Medium
Avenue F	Avenue G	East	R, S	\$ 14,599.01	\$17,853.06	\$		\$ 32,452.07	2	Medium

(Continued on next page)

	ROADWAY: 2ND STREET (CONTINUED)										
			MODIFICATION		SIDEWALK	CURB/GUTTER					
INTERSECTION 1	<b>INTERSECTION 2</b>	STREET SIDE	NEEDED	RAMP COST	COST	COST	TOTAL COST		PRIORITY		
Avenue G	Avenue H	East	R, S	\$ 14 <i>,</i> 599.01	\$17 <i>,</i> 853.06	\$	\$ 32 <i>,</i> 452.07	5	High		
Avenue H	Avenue J	East	R, S	\$ 14,599.01	\$36,756.30	\$	\$ 51,355.31	5	High		
Avenue J	Avenue K	East	R, S	\$ 14,599.01	\$17,853.06	\$	\$ 32,452.07	5	High		
Avenue K	Avenue L	East	R, S	\$ 14,599.01	\$13,127.25	\$	\$ 27,726.26	5	Medium		
Avenue L	Clayton	East	R, S	\$ 14,599.01	\$13,127.25	\$	\$ 27,726.26	5	Medium		
Clayton	Avenue M	East	R, S	\$ 14,599.01	\$13,127.25	\$	\$ 27,726.26	5	Medium		
Avenue M	Avenue N	East	R, S	\$ 14,599.01	\$13,652.34	\$	\$ 28,251.35	5	High		
Avenue N	Avenue O	East	R, S	\$ 14,599.01	\$14,702.52	\$	\$ 29,301.53	5	High		
Avenue O	Avenue P	East	R, S	\$ 14,599.01	\$17,853.06	\$	\$ 32,452.07	5	High		
Avenue P	Avenue Q	East	R, S	\$ 14,599.01	\$17,853.06	\$	\$ 32,452.07	5	High		
Avenue Q	Brian Urlacher	East	R, S	\$ 14,599.01	\$17,853.06	\$	\$ 32,452.07	5	Medium		

SUBTOTAL FOR ROADWAY: \$1,490,313.74

			R	OADWAY: 9TH	STREET				
			CLA	SSIFICATION: C	OLLECTOR				
			MODIFICATION		SIDEWALK				
INTERSECTION 1	INTERSECTION 2		NEEDED	RAMP COST	COST	CURB/GUTTER COST	TOTAL COST		PRIORITY
Dogwood	Birch	West	R, S	\$ 14,599.01	\$ 27,042.14		\$ 41,641.15	5	High
Birch	Aspen	West	R, S	\$ 14,599.01	\$ 13,652.34		\$ 28,251.35	5	Medium
Aspen	Polk	West	R, S	\$ 14,599.01	\$ 6,826.17	\$	\$ 21,425.18	5	Medium
Polk	Tyler	West	R, S	\$ 14,599.01	\$ 13,652.34	\$	\$ 28,251.35	3	Medium
Tyler	Gore	West	S	\$	\$ 13,652.34	\$	\$ 13,652.34	3	Medium
Gore	Harrison	West	S	\$	\$ 13,652.34	\$	\$ 13,652.34	3	Medium
Harrison	Van Buren	West	S	\$	\$ 13,652.34	\$	\$ 13,652.34	3	Medium
Van Buren	Jackson	West	S	\$	\$ 13,652.34	\$	\$ 13,652.34	3	High
Jackson	Tyler	West	S	\$	\$ 13,652.34	\$	\$ 13,652.34	3	High
Taylor	Monroe	West	S	\$	\$ 13,652.34	\$	\$ 13,652.34	3	Medium
Monroe	Madison	West	S	\$	\$ 13,652.34	\$	\$ 13,652.34	3	Medium
Madison	Jefferson	West	S	\$	\$ 13,652.34	\$	\$ 13,652.34	3	High
Jefferson	Avenue D	West	N/A	\$	\$	\$	\$ 0.00	4	N/A
Avenue D	Avenue F	West	S	\$	\$ 41,482.11	\$	\$ 41,482.11	3	Medium
Avenue F	Avenue G	West	S	\$	\$ 14,702.52	\$	\$ 14,702.52	3	Medium
Avenue G	Avenue H	West	S	\$	\$ 16,802.88	\$	\$ 16,802.88	3	Medium
Avenue H	Avenue I	West	S	\$	\$ 17,853.06	\$	\$ 17,853.06	3	High
Avenue I	Avenue J	West	S	\$	\$ 17,853.06	\$	\$ 17,853.06	3	High
Avenue J	Avenue K	West	S	\$	\$ 17,853.06	\$	\$ 17,853.06	5	High
Avenue K	Avenue M/N	West	S	\$	\$ 45,787.85	\$	\$ 45,787.85	5	High
Avenue M/N	Avenue P	West	S	\$	\$ 38,856.66	\$	\$ 38,856.66	5	High
Avenue P	Carter	West	S	\$	\$ 31,505.40	\$	\$ 31,505.40	5	High
Carter	Brian Urlacher	West	S	\$	\$ 5,775.99	\$	\$ 5,775.99	5	High
Dogwood	Cottonwood	East	R, S	\$ 14,599.01	\$ 13,652.34	\$	\$ 28,251.35	3	High
Cottonwood	Birch	East	R, S	\$ 14,599.01	\$ 13,652.34	\$	\$ 28,251.35	3	High
Birch	Aspen	East	R, S	\$ 14,599.01	\$ 13,652.34	\$	\$ 28,251.35	3	High
Aspen	Polk	East	R, S	\$ 14,599.01	\$ 13,652.34	\$	\$ 28,251.35	3	Medium
Polk	Tyler	East	R, S	\$ 14,599.01	\$ 13,652.34	\$	\$ 28,251.35	3	Medium
Tyler	Gore	East	S	\$	\$ 13,652.34	\$	\$ 13,652.34	3	Medium

(Continued on next page)

			ROADW	AY: 9TH STREE	r (continued	)			
			MODIFICATION		SIDEWALK	CURB/GUTTER			
	<b>INTERSECTION 2</b>	STREET SIDE	NEEDED	RAMP COST	COST	COST	TOTAL COST		PRIORITY
Gore	Harrison	East	S	\$	\$ 13 <i>,</i> 652.34	\$	\$ 13 <i>,</i> 652.34	3	Medium
Harrison	Van Buren	East	S	\$	\$ 13,652.34	\$	\$ 13,652.34	3	Medium
Van Buren	Jackson	East	S	\$	\$ 13 <i>,</i> 652.34	\$	\$ 13,652.34	3	Medium
Jackson	Tyler	East	S	\$	\$ 13,652.34	\$	\$ 13,652.34	3	Medium
Taylor	Monroe	East	S	\$	\$ 13,652.34	\$	\$ 13,652.34	3	Medium
Monroe	Madison	East	S	\$	\$ 13,652.34	\$	\$ 13,652.34	3	Medium
Madison	Jefferson	East	S	\$	\$ 13,652.34	\$	\$ 13,652.34	3	Medium
Jefferson	Adams	East	N/A	\$	\$	\$	\$ 0.00	3	N/A
Adams	Washington	East	N/A	\$	\$	\$	\$ 0.00	3	N/A
Washington	Central	East	N/A	\$	\$	\$	\$ 0.00	3	N/A
Central	Avenue A	East	N/A	\$	\$	\$	\$ 0.00	3	N/A
Avenue A	Avenue B	East	N/A	\$	\$	\$	\$ 0.00	3	N/A
Avenue B	Avenue C	East	N/A	\$	\$	\$	\$ 0.00	3	N/A
Avenue C	Avenue D	East	N/A	\$	\$	\$	\$ 0.00	3	N/A
Avenue D	Avenue E	East	S	\$	\$ 17,853.06	\$	\$ 17,853.06	3	Medium
Avenue E	Avenue F	East	S	\$	\$ 17,853.06	\$	\$ 17,853.06	3	Medium
Avenue F	Avenue G	East	S	\$	\$ 17,853.06	\$	\$ 17,853.06	3	Medium
Avenue G	Avenue H	East	S	\$	\$ 17,853.06	\$	\$ 17,853.06	3	Medium
Avenue H	Avenue I	East	S	\$	\$ 17,853.06	\$	\$ 17,853.06	3	Medium
Avenue I	Avenue J	East	S	\$	\$ 17,853.06	\$	\$ 17,853.06	3	High
Avenue J	Avenue K	East	S	\$	\$ 17,853.06	\$	\$ 17,853.06	5	High
Avenue K	Brian Urlacher	East	R,S	\$ 14,599.01	\$136,523.42	\$	\$ 151,122.42	5	High

SUBTOTAL FOR ROADWAY: \$1,003,829.70

				ICATION: PRING	•	•				
			MODIFICATION		SIDEWALK	CU	RB/GUTTER			
<b>INTERSECTION 1</b>	<b>INTERSECTION 2</b>		NEEDED	RAMP COST	COST		COST	TOTAL COST		PRIORITY
Main	Birch	West	R, S	\$ 14,599.01	\$ 51,983.92	\$		\$ 66,582.92	1	High
Birch	Polk	West	S	\$	\$ 35,706.12	\$		\$ 35,706.12	1	High
Polk	Harrison	West	S	\$	\$ 34,655.94	\$		\$ 34,655.94	2	High
Harrison	Van Buren	West	S	\$	\$ 15,752.70	\$		\$ 15,752.70	2	High
Van Buren	Jackson	West	S	\$	\$ 15,752.70	\$		\$ 15,752.70	2	High
Avenue F	Avenue G	West	R, S	\$7,299.50	\$ 17,853.06	\$		\$ 25,152.57	2	High
Avenue G	Avenue H	West	R, S	\$ 14,599.01	\$ 17,853.06	\$		\$ 32,452.07	5	High
Avenue H	Avenue I	West	R, S	\$ 14,599.01	\$ 17,853.06	\$		\$ 32,452.07	5	High
Avenue I	Avenue J	West	R, S	\$ 14,599.01	\$ 17,853.06	\$		\$ 32,452.07	5	High
Avenue J	Avenue K	West	R, S	\$ 14,599.01	\$ 17,853.06	\$		\$ 32,452.07	5	High
Avenue K	Avenue L	West	R, S	\$ 14,599.01	\$ 17,853.06	\$		\$ 32,452.07	5	High
Avenue L	Avenue M	West	R, S	\$ 14,599.01	\$ 17,853.06	\$		\$ 32,452.07	5	High
Avenue M	Avenue N	West	R, S	\$ 14,599.01	\$ 17,853.06	\$		\$ 32,452.07	5	High
Avenue N	Avenue O	West	R, S	\$ 14,599.01	\$ 17,853.06	\$		\$ 32,452.07	5	High
Avenue O	McCalister	West	R, S	\$ 14,599.01	\$ 35,181.03	\$		\$ 49,780.04	5	High
McCalister	Brian Urlacher	West	R, S	\$ 14,599.01	\$ 18,903.24	\$		\$ 33,502.25	5	High
Love	Polk	East	R, S	\$ 14,599.01	\$ 87,690.04	\$		\$ 102,289.05	1	High
Polk	Tyler	East	S	\$	\$ 14,177.43	\$		\$ 14,177.43	1	High
Tyler	Harrison	East	S	\$	\$ 15,752.70	\$		\$ 15,752.70	1	High
Harrison	Van Buren	East	S	\$	\$ 15,752.70	\$		\$ 15,752.70	1	High
Van Buren	Jackson	East	S	\$	\$ 15,752.70	\$		\$ 15,752.70	1	High
Jackson	Monroe	East	S	\$	\$ 15,752.70	\$		\$ 15,752.70	1	High
Monroe	Madison	East	S	\$	\$ 15,752.70	\$		\$ 15,752.70	1	High
Madison	Jackson	East	S	\$	\$ 15,752.70	\$		\$ 15,752.70	1	High
Avenue F	Avenue G	East	R, S	\$7,299.50	\$ 17,853.06	\$		\$ 25,152.57	1	High
Avenue G	Avenue H	East	R, S	\$ 14,599.01	\$ 17,853.06	\$		\$ 32,452.07	1	High
Avenue H	Avenue I	East	R, S	\$ 14,599.01	\$ 17,853.06	\$		\$ 32,452.07	1	High
Avenue I	Avenue J	East	R, S	\$ 14,599.01	\$ 17,853.06	\$		\$ 32,452.07	1	High

ROADWAY: MAIN STREET (STATE HIGHWAY)

(Continued on next page)

	ROADWAY: MAIN STREET (CONTINUED)											
INTERSECTION	1 INTERSECTION 2	STREET SIDE	MODIFICATION NEEDED	RAMP COST	SIDEWALK COST		/GUTTER OST	TOTAL COST		PRIORITY		
Avenue J	Avenue K	East	R, S	\$ 14,599.01	\$ 17,853.06			\$ 32 <i>,</i> 452.07	1	High		
Avenue K	Avenue L	East	R, S	\$ 14,599.01	\$ 17,853.06	\$		\$ 32,452.07	5	High		
Avenue L	Avenue M	East	R, S	\$ 14,599.01	\$ 17,853.06	\$		\$ 32,452.07	5	High		
Avenue M	Avenue N	East	R, S	\$ 14,599.01	\$ 17,853.06	\$		\$ 32,452.07	5	High		
Avenue N	Avenue O	East	R, S	\$ 14,599.01	\$ 17,853.06	\$		\$ 32,452.07	5	High		
Avenue O	Avenue P	East	R, S	\$ 14,599.01	\$ 17,853.06	\$		\$ 32,452.07	5	High		
Avenue P	McCalister	East	R, S	\$ 14,599.01	\$ 29,195.01	\$		\$ 43,794.01	5	High		
McCalister	Avenue R	East	R, S	\$ 14,599.01	\$ 8,401.44	\$		\$ 23,000.45	5	High		

SUBTOTAL FOR ROADWAY: \$1,084,242.04

ROADWAY: AVENUE R CLASSIFICATION: COLLECTOR													
	MODIFICATION SIDEWALK CURB/GUTTER												
<b>INTERSECTION 1</b>	<b>INTERSECTION 2</b>	STREET SIDE	NEEDED	RAMP COST	COST		COST	TOTAL COST		PRIORITY			
Main	Love	North	R, S	\$ 14,599.01	\$ 4,988.36	\$		\$ 19,587.36	5	Medium			
Love	Commercial	North	R, S	\$ 14,599.01	\$76,663.15	\$		\$ 91,262.16	5	Medium			
Main	Love	South	R, S	\$ 14,599.01	\$14,702.52	\$		\$ 29,301.53	5	Medium			
Love	Commercial	South	R, S	\$ 14,599.01	\$60,175.32	\$		\$ 74,774.33	5	Medium			

SUBTOTAL FOR ROADWAY: \$214,925.38

	ROADWAY: BRIAN URLACHER CLASSIFICATION: MINOR ARTERIAL											
			MODIFICATION		SIDEWALK	CURB/GUTTER						
<b>INTERSECTION 1</b>	<b>INTERSECTION 2</b>	STREET SIDE	NEEDED	RAMP COST	COST	COST	TOTAL COST		PRIORITY			
Main	McCalister	North	R, S	\$ 14,599.01	\$ 27,567.23	\$	\$ 42,166.24	5	Medium			
McCalister	2nd	North	R, S	\$ 14,599.01	\$ 18,115.61	\$	\$ 32,714.61	5	Low			
2nd	4th	North	R, S	\$ 14,599.01	\$ 38,594.12	\$	\$ 53,193.13	5	Low			
4th	6th	North	R, S	\$ 14,599.01	\$ 27,829.77	\$	\$ 42,428.78	5	Medium			
6th	9th	North	R, S	\$ 14,599.01	\$ 66,528.91	\$	\$ 81,127.92	5	Medium			
9th	17th	North	R, S, C, G	\$ 14,599.01	\$ 51,383.46	\$ 50 <i>,</i> 557.66	\$ 216,540.13	5	Medium			
Main	2nd	South	R, S	\$ 14,599.01	\$ 51,983.92	\$	\$ 66,582.92	5	Medium			
2nd	Avenue R	South	R, S, C, G	\$ 14,599.01	\$ 62,545.03	\$ 27,285.09	\$ 304,429.12	5	Low			

SUBTOTAL FOR ROADWAY: \$839,182.85

			-	DADWAY: 17TH FICATION: MIN	-				
			MODIFICATION		SIDEWALK	CURB/GUTTER			
<b>INTERSECTION 1</b>	<b>INTERSECTION 2</b>	STREET SIDE	NEEDED	RAMP COST	COST	COST	TOTAL COST		PRIORITY
Avenue R	Avenue J	West	R, S, C, G	\$ 14,599.01	\$124,446.34	\$ 76,077.24	\$ 215,122.59	5	Low
Avenue J	Avenue D	West	R, S, C, G	\$7,299.50	\$119,720.53	\$ 73,188.23	\$ 200,208.27	5	Low
Jefferson	Colonial	West	R, S, C, G	\$7,299.50	\$ 42,007.20	\$ 25,680.08	\$ 74,986.79	5	Low
Colonial	Jackson	West	R, S, C, G	\$ 14,599.01	\$ 16,697.86	\$ 10,207.83	\$ 41,504.70	5	Low
Jackson	Van Buren	West	R, S, C, G	\$ 14,599.01	\$ 15,962.74	\$ 9,758.43	\$ 40,320.18	5	Low
Van Buren	Dogwood	West	R, S, C, G	\$ 14,599.01	\$122,608.53	\$ 74,953.73	\$ 212,161.27	5	Low
Avenue R	Avenue J	East	R, S, C, G	\$ 14,599.01	\$ 24,446.34	\$ 76,077.24	\$ 215,122.59	5	Low
Avenue J	Avenue M	East	R, S, C, G	\$ 14,599.01	\$ 63,798.44	\$ 39,001.62	\$ 117,399.07	5	Low
Avenue M	Clayton	East	R, S, C, G	\$ 14,599.01	\$ 15,227.61	\$ 9 <i>,</i> 309.03	\$ 39,135.65	5	Low
Clayton	Avenue L	East	R, S, C, G	\$ 14,599.01	\$ 15,227.61	\$ 9 <i>,</i> 309.03	\$ 39,135.65	5	Low
Avenue L	Avenue I	East	R, S, C, G	\$ 14,599.01	\$ 49,621.01	\$ 30,334.59	\$ 94,554.61	5	Low
Avenue I	Parkview	East	R, S, C, G	\$ 14,599.01	\$ 48,045.74	\$ 29,371.59	\$ 92,016.34	5	Low
Parkview	Avenue F	East	R, S, C, G	\$ 14,599.01	\$ 9,189.08	\$ 5,617.52	\$ 29,405.60	5	Low
Avenue F	Avenue D	East	R, S, C, G	\$7,299.50	\$ 32,030.49	\$ 19,581.06	\$ 58,911.06	5	Low
Jefferson	Jackson	East	R, S, C, G	\$7,299.50	\$ 57,234.82	\$ 34,989.11	\$ 99,523.43	5	Low
Jackson	Polk	East	R, S, C, G	\$7,299.50	\$ 78,763.51	\$ 48,150.15	\$ 134,213.16	5	Low
Polk	Dogwood	East	R, S, C, G	\$7,299.50	\$ 55 <i>,</i> 922.09	\$ 34,186.61	\$ 97,408.20	5	Low

SUBTOTAL FOR ROADWAY: \$1,801,129.16

MODIFICATION LEGEND: R --- Ramp, S --- Sidewalk, C --- Curb, G --- Gutter

	ROADWAY: GUM STREET CLASSIFICATION: MINOR ARTERIAL											
	MODIFICATION SIDEWALK CURB/GUTTER											
INTERSECTION 2	NTERSECTION 1 INTERSECTION 2 STREET SIDE NEEDED RAMP COST COST COST TOTAL COST PRIOR											
Dearduff	Main	North	R, S	\$ 14,599.01	\$12,339.62	\$	\$ 26,938.62	1	Low			
Main	1st	North	R, S	\$ 14,599.01	\$19,428.33	\$	\$ 34,027.34	1	Low			
1st	2nd	North	R, S	\$ 14,599.01	\$17,853.06	\$	\$ 32,452.07	1	Low			
2nd	3rd	North	R, S	\$ 14,599.01	\$13,127.25	\$	\$ 27,726.26	1	Low			
3rd	Cemetery	North	R, S, C, G	\$ 14,599.01	\$71,937.34	\$ 43,977.14	\$ 130,513.48	1	Low			
Main	2nd	South	R, S, C, G	\$ 14,599.01	\$35,181.03	\$ 21,507.07	\$ 71,287.11	1	Low			

SUBTOTAL FOR ROADWAY: \$322,944.88

			-	NAY: COMMER					
			MODIFICATION		SIDEWALK	CURB/GUTTER			
INTERSECTION 1	INTERSECTION 2	STREET SIDE	NEEDED	RAMP COST	COST	COST	TOTAL COST		PRIORITY
Dogwood	Van Buren	West	R, S, C, G	\$ 14,599.01	\$126,546.70	\$ 77,361.24	\$ 218,506.95	1	Low
Van Buren	Madison	West	R, S, C, G	\$ 14,599.01	\$57 <i>,</i> 549.87	\$ 35,181.71	\$ 107,330.59	1	Low
Madison	Jefferson	West	R, S, C, G	\$ 14,599.01	\$17,853.06	\$ 10,914.03	\$ 43,366.10	1	Low
Jefferson	Adams	West	R, S, C, G	\$ 14,599.01	\$17,853.06	\$ 10,914.03	\$ 43,366.10	1	Low
Adams	Washington	West	R, S, C, G	\$ 14,599.01	\$17,853.06	\$ 10,914.03	\$ 43,366.10	1	High
Washington	Central	West	R, S, C, G	\$7,299.50	\$17,853.06	\$ 10,914.03	\$ 36,066.60	1	High
Central	Avenue D	West	R, S, C, G	\$ 14,599.01	\$75,612.97	\$ 46,224.14	\$ 136,436.12	1	High
Avenue D	Avenue K	West	S, C, G	\$	\$133,950.47	\$ 81,887.36	\$ 215,837.83	1	High
Avenue K	Avenue R	West	R, S, C, G	\$ 14,599.01	\$135,998.33	\$ 83,139.26	\$ 233,736.59	5	Low
Avenue R	Main	West	R, S, C, G	\$ 14,599.01	\$ 78,238.42	\$ 47,829.15	\$ 140,666.58	5	Low
Madison	Jefferson	East	R, S, C, G	\$ 14,599.01	\$ 17,853.06	\$ 10,914.03	\$ 43,366.10	1	Low
Jefferson	Fairview	East	R, S, C, G	\$ 14,599.01	\$ 6,301.08	\$ 3,852.01	\$ 24,752.10	1	Low
Fairview	Air	East	R, S, C, G	\$ 14,599.01	\$ 12,602.16	\$ 7,704.02	\$ 34,905.19	1	Low
Air	Washington	East	R, S, C, G	\$ 14,599.01	\$ 12,182.09	\$ 7,447.22	\$ 34,228.32	1	Low
Washington	Avenue B	East	R, S, C, G	\$ 14,599.01	\$ 54,924.42	\$ 33 <i>,</i> 576.70	\$ 103,100.13	1	High

(Continued on next page)

	ROADWAY: COMMERCIAL STREET (CONTINUED)										
			MODIFICATION		SIDEWALK	CURB/GUTTER					
<b>INTERSECTION 1</b>	<b>INTERSECTION 2</b>	STREET SIDE	NEEDED	RAMP COST	COST	COST	TOTAL COST		PRIORITY		
Avenue B	Avenue D	East	R, S, C, G	\$ 14,599.01	\$ 36,756.30	\$ 22,470.07	\$ 73,825.38	1	High		
Avenue D	Chaparral Park	East	S, C, G	\$	\$ 91,575.71	\$ 55,982.57	\$ 147,558.28	1	High		
Chaparral Park	Avenue K	East	R, S, C, G	\$ 14,599.01	\$ 39,381.75	\$ 24,075.08	\$ 78,055.84	1	High		
Avenue K	LCDC	East	R, S, C, G	\$ 14,599.01	\$ 47,940.72	\$ 29,307.39	\$ 91,847.12	5	Low		
LCDC	Avenue R	East	R, S, C, G	\$ 14,599.01	\$ 86 <i>,</i> 009.75	\$ 52 <i>,</i> 579.96	\$ 153,188.72	5	Low		
Avenue R	Main	East	R, S, C, G	\$ 14,599.01	\$ 78,238.42	\$ 47,829.15	\$ 140,666.58	5	Low		
		Last	1, 3, 6, 6	Ŷ I 1,355.01				5	1-011		

*SUBTOTAL FOR ROADWAY:* \$ 2,144,173.34

	ROADWAY: 6TH STREET CLASSIFICATION: PUBLIC FACILITY ACCESS											
MODIFICATION SIDEWALK CURB/GUTTER												
<b>INTERSECTION 1</b>	<b>INTERSECTION 2</b>	STREET SIDE	NEEDED	RAMP COST	COST	COST	TOTAL COST		PRIORITY			
Avenue N	Brian Urlacher	West	R, S	\$ 14,599.01	\$ 66 <i>,</i> 686.44	\$	\$ 81,285.44	5	High			
Avenue K	Clayton	East	R, S	\$ 14,599.01	\$ 28 <i>,</i> 354.86	\$	\$ 42,953.87	5	High			
Clayton	Avenue N	East	R, S	\$ 14,599.01	\$ 28,354.86	\$	\$ 42,953.87	5	High			
Avenue N	Avenue O	East	R, S	\$ 14,599.01	\$ 14,177.43	\$	\$ 28,776.44	5	High			
Avenue O	Avenue P	East	R, S	\$ 14,599.01	\$ 17 <i>,</i> 853.06	\$	\$ 32,452.07	5	High			
Avenue P	Avenue Q	East	R, S	\$ 14,599.01	\$ 17,853.06	\$	\$ 32,452.07	5	High			
Avenue Q	Brian Urlacher	East	R, S	\$ 14,599.01	\$ 17,853.06	\$	\$ 32,452.07	5	High			

SUBTOTAL FOR ROADWAY: \$293,325.83

	ROADWAY: AVENUE J CLASSIFICATION: PUBLIC FACILITY ACCESS											
			MODIFICATION		SIDEWALK	CURB/GUTTER						
INTERSEC	CTION 1 INTERSECTION 2	STREET SIDE	NEEDED	RAMP COST	COST	COST	TOTAL COST		PRIORITY			
1st	2nd	\$	\$ 32,452.07	1	High							
-	SUBTOTAL FOR ROADWAY: \$32,452.07											

	ROADWAY: 3RD STREET CLASSIFICATION: PUBLIC FACILITY ACCESS											
	MODIFICATION SIDEWALK CURB/GUTTER											
<b>INTERSECTION 1</b>	INTERSECTION 2	STREET SIDE	NEEDED	RAMP COST	COST	COST	TOTAL COST		PRIORITY			
Jefferson	Jackson	West	R, S	\$ 14,599.01	\$ 57,234.82	\$	\$ 71,833.82	2	High			
Jefferson	Jackson	East	R, S	\$ 14,599.01	\$ 57,234.82	\$	\$ 71,833.82	2	High			

SUBTOTAL FOR ROADWAY: \$143,667.65

	ROADWAY: E. Jefferson CLASSIFICATION: PUBLIC FACILITY ACCESS											
	MODIFICATION SIDEWALK CURB/GUTTER											
<b>INTERSECTION 1</b>	<b>INTERSECTION 2</b>	STREET SIDE	NEEDED	RAMP COST	COST	COST	TOTAL COST		PRIORITY			
Commercial	Roosevelt	South	R, S	\$ 14,599.01	\$ 20,478.51	\$	\$ 35,077.52	1	High			
Commercial	Roosevelt	North	R, S	\$ 14,599.01	\$ 32,293.04	\$	\$ 46,892.05	1	High			
Roosevelt	Air	South	R, S	\$ 14,599.01	\$ 16,802.88	\$	\$ 31,401.89	1	High			
Roosevelt	Curry	North	R, S	\$ 14,599.01	\$ 32,555.58	\$	\$ 47,154.59	1	High			

SUBTOTAL FOR ROADWAY: \$160,526.05

	ROADWAY: AIR CLASSIFICATION: PUBLIC FACILITY ACCESS											
	MODIFICATION SIDEWALK CURB/GUTTER											
INTERSECTION	1 INTERSECTION 2	STREET SIDE	NEEDED	RAMP COST	COST	COST	TOTAL COST		PRIORITY			
Jefferson	Parkview	West	R, S	\$ 14,599.01	\$ 10,501.80	\$	\$ 25,100.81	1	High			
Jefferson												

SUBTOTAL FOR ROADWAY: \$50,201.62

	ROADWAY: PARKVIEW CLASSIFICATION: PUBLIC FACILITY ACCESS											
	MODIFICATION SIDEWALK CURB/GUTTER											
INTERSECT	TION 1 INTERSECTION 2	STREET SIDE	NEEDED	RAMP COST	COST	COST	TOTAL COST		PRIORITY			
Air	Roosevelt	North	R, S	\$ 14,599.01	\$ 15,752.70	\$	\$ 30,351.71	1	High			
Air												

SUBTOTAL FOR ROADWAY: \$60,703.42

#### ESTIMATED TOTAL TRANSITION PLAN CONSTRUCTION COST: \$13,489,139.37

Local High Priority Total: \$4,169,227.30

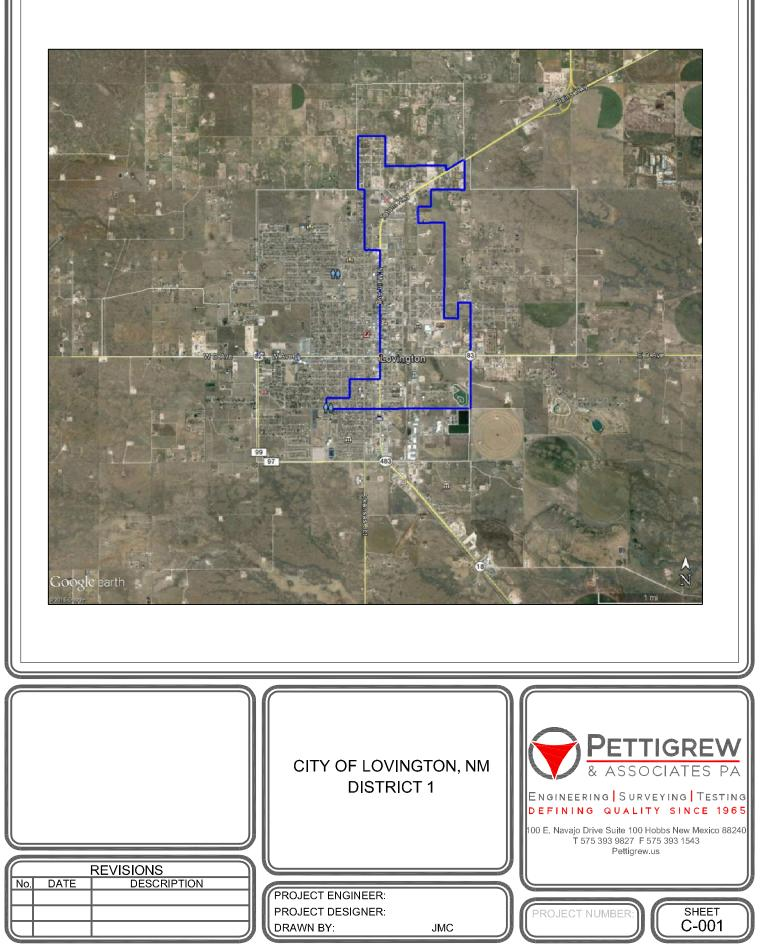
High Priority Total (State Managed Roadways): \$1,348,576.89

Medium Priority Total: \$4,146,997.22

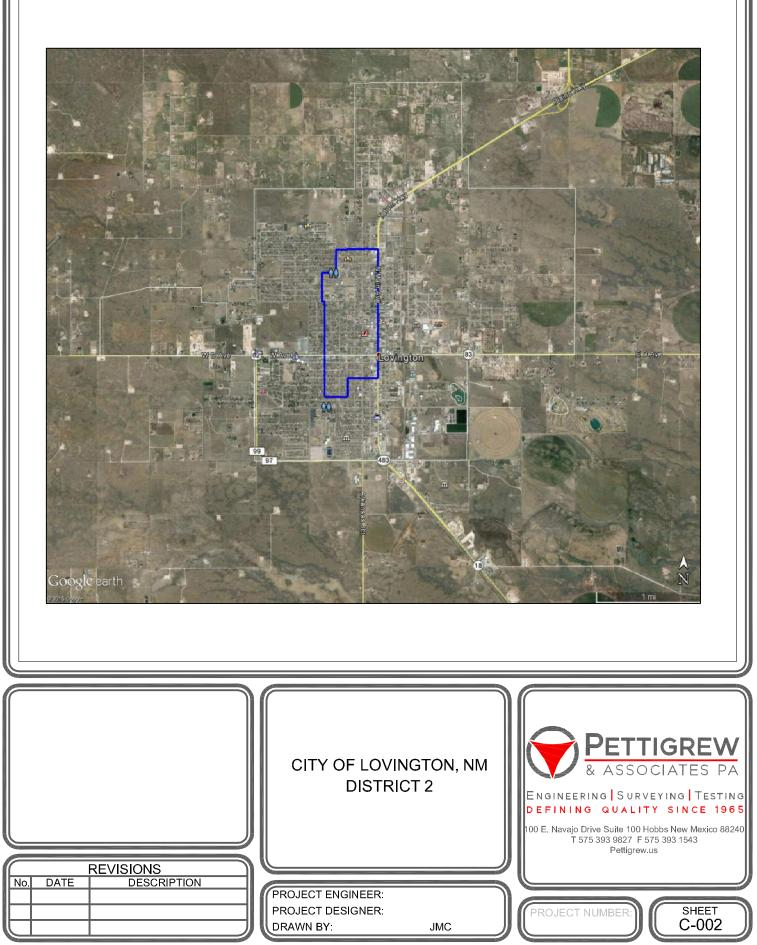
Low Priority Total: \$3,824,337.96

Appendix C

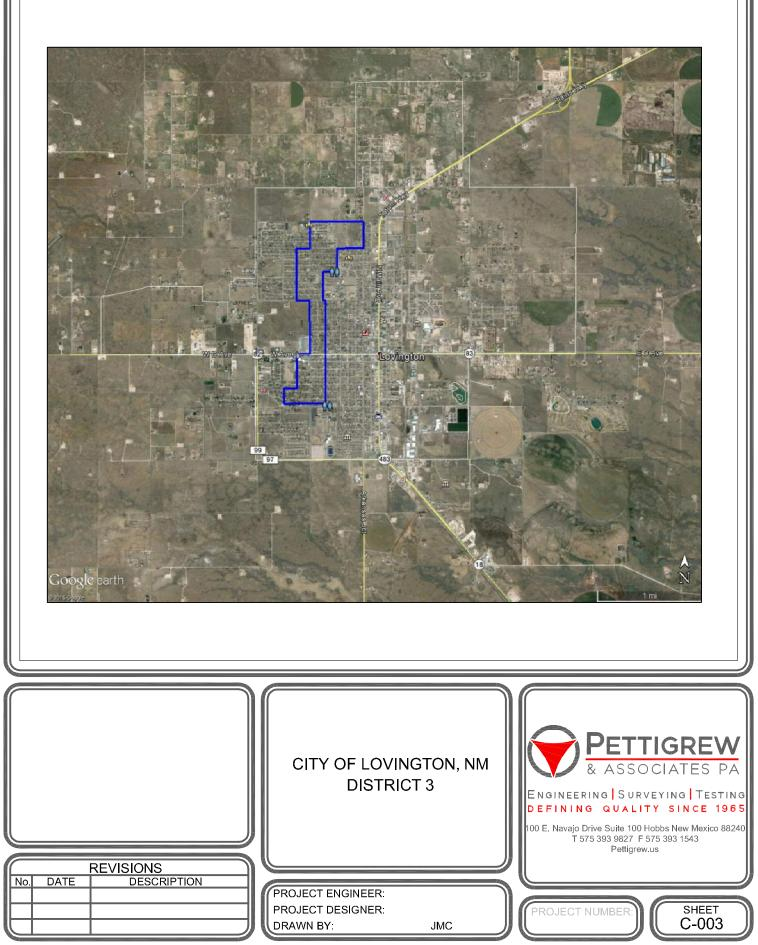
**City District Maps** 



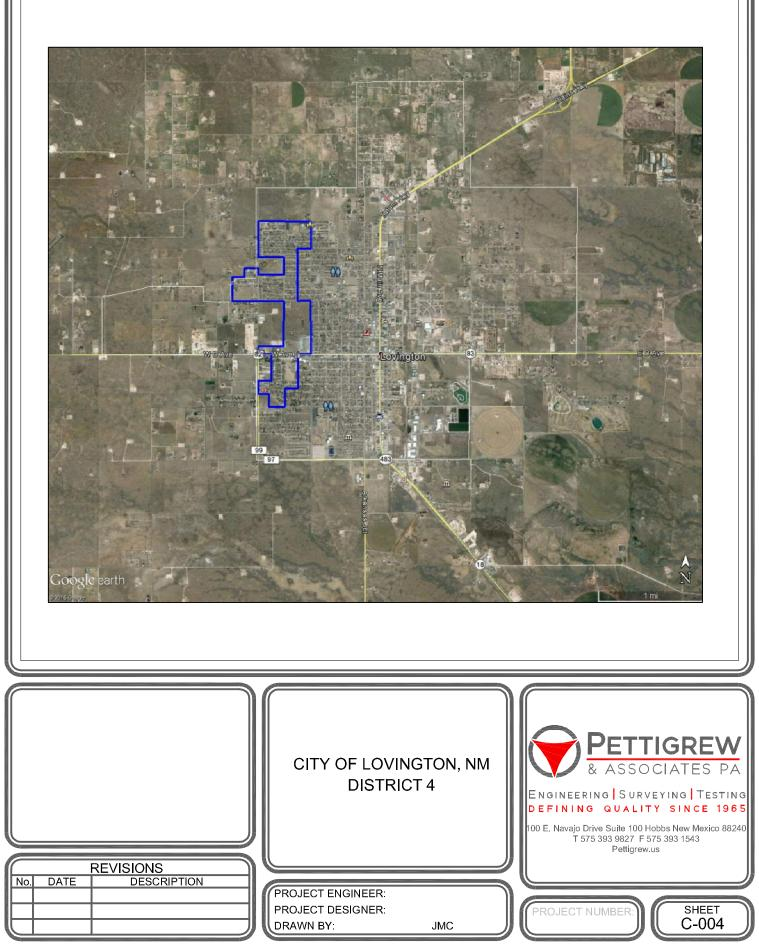
C:\Users\JonathanCarey\Desktop\Lovington\_KMZ\Lovington Districts.dwg 6/22/2015 12:30 PM



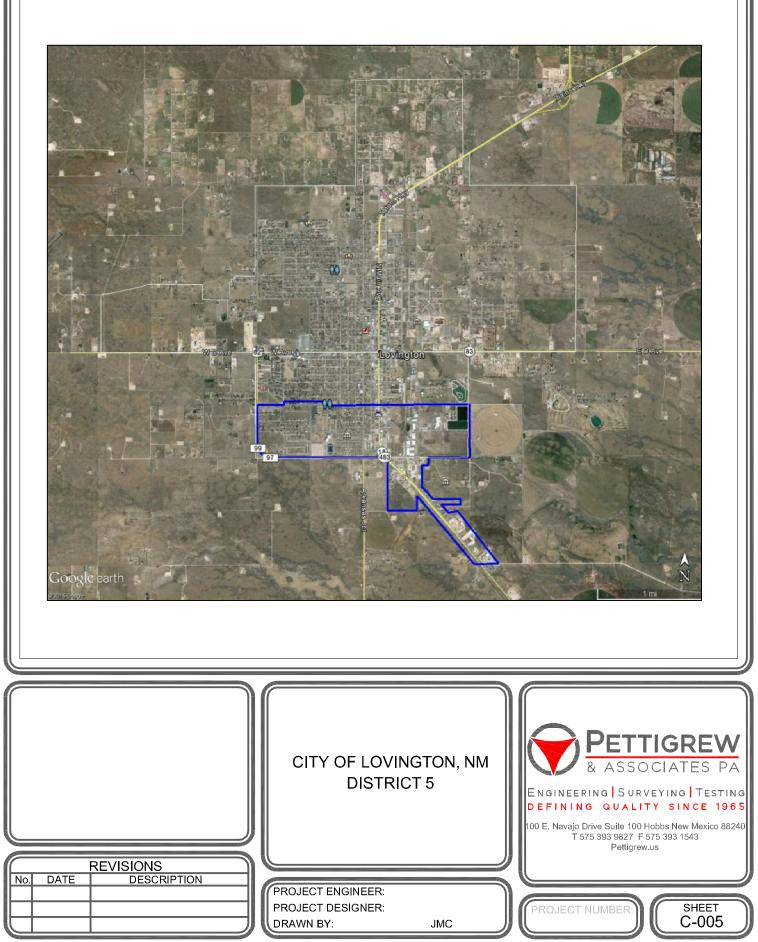
C:\Users\JonathanCarey\Desktop\Lovington\_KMZ\Lovington Districts.dwg 6/22/2015 12:32 PM



C:\Users\JonathanCarey\Desktop\Lovington\_KMZ\Lovington Districts.dwg 6/22/2015 12:34 PM



C:\Users\JonathanCarey\Desktop\Lovington\_KMZ\Lovington Districts.dwg 6/22/2015 12:36 PM



C:\Users\JonathanCarey\Desktop\Lovington\_KMZ\Lovington Districts.dwg 6/22/2015 12:38 PM

Appendix D

**District Intersection Count** 

Dire	-					
N/S	E/W	1/4	1/2	3/4	1	Type of Intersection
7th	К	Х				4Leg
7th	J		Х			4Leg
5th	К		Х			4Leg
5th	J				Х	4Leg
4th	К		Х			4Leg
4th	J				Х	4Leg
4th	I		Х			4Leg
4th	Н		Х			4Leg
4th	G	Х				4Leg
3rd	K		Х			4Leg
3rd	J				Х	4Leg
3rd					Х	4Leg
3rd	н				Х	4Leg
3rd	G		Х			4Leg
3rd	Gum	Х				Т
3rd	Juniper		Х			Т
3rd	Kingwood		Х			Т
3rd	Larch		Х			Т
2nd	К		Х			4Leg
2nd	J				Х	4Leg
2nd					Х	Т
2nd	Н				Х	4Leg
2nd	G		Х			4Leg
2nd	Polk	Х				Т
2nd	Birch					Т
2nd	Gum	Х		Х		4Leg
1st	К		Х			4Leg
1st	J				Х	4Leg
1st					Х	Т
1st	Н				Х	4Leg
1st	G		Х			4Leg
1st	Polk		Х			4Leg
1st	Birch				Х	4Leg
1st	Gum				Х	T
1st	Ivy				X	4Leg
1st	Juniper				X	4Leg
1st	Kingwood				X	4Leg
1st	Larch				X	4Leg
1st	Mesquite				X X	T
Main	K		Х		- •	4Leg
Main	J				Х	4Leg
Main					<u>х</u> Х	4Leg
Main	н н				X X	4Leg
Main	G			Х	~	4Leg
Main	F F		Х	~		4Leg

			District	1				
Dire	Direction % of Intersection in District							
N/S	E/W	1/4	1/2	3/4	1	Type of Intersection		
Main	E		Х			4Leg		
Main	D		Х			4Leg		
Main	C		Х			4Leg		
Main	В		Х			4Leg		
Main	A		Х			4Leg		
Main	Central		Х			4Leg		
Main	Washington		Х			4Leg		
Main	Adams		Х			4Leg		
Main	Jefferson		Х			4Leg		
Main	Madison		Х			4Leg		
Main	Monroe		Х			4Leg		
Main	Jackson		Х			4Leg		
Main	Van Buren		Х			4Leg		
Main	Harrison		Х			4Leg		
Main	Tyler		Х			4Leg		
Main	Polk			Х		4Leg		
Main	Birch				Х	4Leg		
Main	Love				Х	4Leg		
Main	Deardruff				Х	Т		
Main	Gum				Х	4Leg		
Main	Juniper				Х	Т		
Main	Juniper				Х	Т		
Main	Kingwood				Х	Т		
Main	Larch				Х	Т		
Main	Mesquite				Х	Т		
Love	К		Х			4Leg		
Love	J				Х	4Leg		
Love					Х	4Leg		
Love	Н				Х	4Leg		
Love	G				Х	4Leg		
Love	F				Х	4Leg		
Love	E				Х	4Leg		
Love	D				Х	4Leg		
Love	С				Х	4Leg		
Love	B				X	4Leg		
Love	A				X	4Leg		
Love	Central				X	4Leg		
Love	Washington				X	4Leg		
Love	Adams				X	4Leg		
Love	Jefferson				X	4Leg		
Love	Madison				X	4Leg		
Love	Monroe		<u> </u>	1	X	4Leg		
Love	Jackson				X	4Leg		
Love	Van Buren				X	4Leg		
Love	Harrison				X	4Leg		

			District	: 1		
Dire	ction	9	6 of Interse	ction in Dist	rict	
N/S	E/W	1/4	1/2	3/4	1	Type of Intersection
Love	Tyler				Х	4Leg
Love	Polk				Х	4Leg
Love	Aspen				Х	Т
Love	Birch				Х	Т
Love	Elm				Х	Т
East	D				Х	4Leg
East	С				Х	Т
East	А				Х	Т
East	Central				Х	4Leg
East	Washington				Х	4Leg
East	Adams				Х	4Leg
East	Jefferson				Х	4Leg
East	Madison				Х	4Leg
East	Monroe				Х	4Leg
East	Jackson				Х	4Leg
East	Van Buren				Х	4Leg
East	Polk				Х	Т
Forrest	Forrest				Х	Т
Commercial	К		Х			4Leg
Commercial	D				Х	4Leg
Commercial	В				Х	Т
Commercial	Washington				Х	4Leg
Commercial	Fairview				Х	Т
Commercial	Jefferson				Х	4Leg
Commercial	Madison				Х	4Leg
Commercial	Van Buren				X	4Leg
Commercial	Main				Х	Т
Fairview	Washington				Х	Т
Fairview	Park				X	4Leg
Roosevelt	D				Х	Т
Roosevelt	В				Х	Т
Roosevelt	Washington				X	Т
Roosevelt	Park				Х	4Leg
Roosevelt	Jefferson				Х	Т
Air	Washington		1		Х	Т
Curry	D		1		Х	Т
Curry	С				Х	Т
Curry	В				Х	Т
Curry	Washington				Х	Т
Curry	Jefferson				Х	Т
Curry	Madison				Х	Т
Curry	Monroe				Х	Т
Industrial	К	Х				Т
Industrial	D				Х	4Leg
Industrial	С				Х	Т

District 1								
Dire	ction							
N/S	E/W	1/4	1/2	3/4	1	Type of Intersection		
Industrial	Washington				Х	Т		
Industrial	Jefferson	Х				Т		

			Dist	rict 2		
	Direction	rict				
N/S	E/W	1/4	1/2	3/4	1	Type of Intersection
8th	Jefferson	Х				Т
8th	Madison		Х			Т
8th	Monroe		Х			Т
8th	Taylor		Х			4Leg
8th	Jackson		Х			4Leg
8th	Van Buren	Х				4Leg
7th	I		Х			4Leg
7th	Н		Х			4Leg
7th	G		Х			4Leg
7th	F		Х			4Leg
7th	E		Х			4Leg
7th	D		Х			4Leg
7th	С		Х			4Leg
7th	В		Х		1	4Leg
7th	A		Х			4Leg
7th	Central		Х			4Leg
7th	Washington		Х			4Leg
7th	Adams		Х			4Leg
7th	Jefferson		Х			Т
7th	Jackson				Х	Т
6th	В				X	Т
6th	A				X	4Leg
6th	Central				Х	4Leg
6th	Washington				Х	Т
6th	Adams				X	Т
6th	Jefferson				Х	Т
6th	Jackson				Х	Т
6th	Van Buren			Х		Т
6th	Harrison		Х			Т
6th	Tyler				Х	Т
6th	Polk	Х				4Leg
5th	I				X	4Leg
5th	Н				Х	4Leg
5th	G				X	4Leg
5th	F				Х	4Leg
5th	E				X	4Leg
5th	D				Х	4Leg
5th	С				X	4Leg
5th	В				Х	4Leg
5th	А				X	4Leg
5th	Central				X	4Leg
5th	Washington				X	4Leg
5th	Adams				X	4Leg
5th	Jefferson				X	Т
5th	Monroe				Х	Т

			Dist	rict 2		
[	Direction	ict				
N/S	E/W	1/4	1/2	3/4	1	Type of Intersection
5th	Jackson				Х	4Leg
5th	Van Buren				Х	T
4th	I		Х			4Leg
4th	Н		Х			4Leg
4th	G			Х		4Leg
4th	F				Х	4Leg
4th	E				Х	4Leg
4th	D				Х	4Leg
4th	С				Х	4Leg
4th	В				Х	4Leg
4th	A				Х	4Leg
4th	Central				Х	4Leg
4th	Washington				Х	4Leg
4th	Adams				Х	4Leg
4th	Jefferson				Х	Т
4th	Jackson				Х	Т
4th	Van Buren				Х	4Leg
4th	Harrison				Х	4Leg
4th	Tyler				Х	4Leg
4th	Polk		Х			Т
3rd	G		Х			4Leg
3rd	F				Х	4Leg
3rd	E				Х	4Leg
3rd	D				Х	4Leg
3rd	С				Х	4Leg
3rd	В				Х	4Leg
3rd	А				Х	4Leg
3rd	Central				Х	4Leg
3rd	Washington				Х	4Leg
3rd	Adams				Х	4Leg
3rd	Jefferson				Х	4Leg
3rd	Jackson				Х	4Leg
3rd	Van Buren		Х			Т
2nd	G		Х			4Leg
2nd	F				Х	4Leg
2nd	E				Х	4Leg
2nd	D				Х	4Leg
2nd	С				Х	4Leg
2nd	В				Х	4Leg
2nd	A				Х	4Leg
2nd	Central				Х	4Leg
2nd	Washington				Х	4Leg
2nd	Adams				Х	4Leg
2nd	Jefferson				Х	4Leg
2nd	Madison				Х	Т

			Dist	rict 2		
0	Direction					
N/S	E/W	1/4	1/2	3/4	1	Type of Intersection
2nd	Monroe				Х	Т
2nd	Jackson				Х	4Leg
2nd	Van Buren				Х	4Leg
2nd	Harrison				Х	4Leg
2nd	Tyler				Х	4Leg
2nd	Polk		Х			Т
1st	G		Х			4Leg
1st	F				Х	4Leg
1st	E				Х	4Leg
1st	D				Х	4Leg
1st	С				Х	4Leg
1st	В				Х	4Leg
1st	А				Х	4Leg
1st	Central				Х	4Leg
1st	Washington				Х	4Leg
1st	Adams				Х	4Leg
1st	Jefferson				Х	4Leg
1st	Madison				Х	4Leg
1st	Monroe				Х	4Leg
1st	Jackson				Х	4Leg
1st	Van Buren				Х	4Leg
1st	Harrison				Х	4Leg
1st	Gore				Х	4Leg
1st	Polk		Х			4Leg
Main	G	Х				4Leg
Main	F		Х			4Leg
Main	E		Х			4Leg
Main	D		Х			4Leg
Main	С		Х			4Leg
Main	В		Х			4Leg
Main	А		Х			4Leg
Main	Central		Х			4Leg
Main	Washington		Х			4Leg
Main	Adams		Х			4Leg
Main	Jefferson		Х			4Leg
Main	Madison		Х			4Leg
Main	Monroe		Х			4Leg
Main	Jackson		Х			4Leg
Main	Van Buren		Х			4Leg
Main	Harrison		Х			4Leg
Main	Tyler		Х			Т
Main	Polk	Х				4Leg

			District	3		
Di	rection					
N/S	E/W	25%	50%	75%	100%	Type of Intersection
13th	J		Х			4Leg
13th			X			4Leg
11th	J				Х	4Leg
11th					Х	4Leg
11th	Н		X			4Leg
11th	F				Х	Т
11th	June				Х	Т
11th	Jefferson	Х				Т
11th	Madison		X			4Leg
11th	Monroe		X			4Leg
11th	Taylor		X			4Leg
11th	Jackson		Х			4Leg
11th	Van Buren		Х			4Leg
11th	Harrison		Х			4Leg
11th	Gore		Х			4Leg
11th	Tyler		Х			4Leg
11th	Polk	Х				Т
9th	J				Х	4Leg
9th					Х	4Leg
9th	Н				Х	4Leg
9th	G				Х	4Leg
9th	К				Х	4Leg
9th	J				Х	4Leg
9th					Х	4Leg
9th	Н				Х	4Leg
9th	G				Х	4Leg
9th	F				Х	4Leg
9th	E			Х		Т
9th	D			Х		4Leg
9th	C		X			Т
9th	В		Х			Т
9th	A		Х			Т
9th	Central		Х			Т
9th	Washington		Х			Т
9th	Adams		Х			Т
9th	Jefferson			Х		4Leg
9th	Madison				Х	4Leg
9th	Monroe				Х	4Leg
9th	Taylor				Х	4Leg
9th	Jackson				Х	4Leg
9th	Van Buren				Х	4Leg
9th	Harrison				Х	4Leg
9th	Gore				Х	4Leg
9th	Tyler				Х	4Leg
9th	Polk			Х		4Leg

			District	3		
D	irection	%	6 of Intersect	tion in Distr	ict	
N/S	E/W	25%	50%	75%	100%	Type of Intersection
9th	Aspen		Х			4Leg
9th	Birch		Х			4Leg
9th	Cottonwood		Х			Т
9th	Dogwood		Х			Т
8th	В		Х			Т
8th	A				Х	4Leg
8th	Central				Х	4Leg
8th	Washington				Х	4Leg
8th	Adams				Х	4Leg
8th	Jefferson		Х			4Leg
8th	Madison		Х			Т
8th	Monroe		Х			Т
8th	Taylor		Х			4Leg
8th	Jackson		Х			4Leg
8th	Van Buren		Х			4Leg
8th	Harrison				Х	4Leg
8th	Gore				Х	4Leg
8th	Tyler				Х	4Leg
8th	Polk				Х	Т
7th	J		Х			4Leg
7th	I		Х			4Leg
7th	H		Х			4Leg
7th	G		Х			4Leg
7th	К		Х			4Leg
7th	J		Х			4Leg
7th	1		Х			4Leg
7th	Н		Х			4Leg
7th	G		Х			4Leg
7th	F		Х			4Leg
7th	E		Х			4Leg
7th	D		Х			4Leg
7th	C		Х			4Leg
7th	В		Х			4Leg
7th	A		Х			4Leg
7th	Central		Х			4Leg
7th	Washington		Х			4Leg
7th	Adams		Х			4Leg
7th	Jefferson		Х			4Leg
7th	Madison		Х			4Leg
7th	Monroe		Х			4Leg
7th	Taylor		Х			4Leg
7th	Jackson		Х			4Leg
7th	Van Buren			Х		4Leg
7th	Harrison				Х	4Leg
7th	Gore				Х	4Leg

	District 3										
Di	rection	%	of Intersect	ion in Distr	ict						
N/S	E/W	25%	50%	75%	100%	Type of Intersection					
7th	Tyler				Х	4Leg					
7th	Polk				Х	Т					
7th	Aspen				Х	Т					
7th	Birch				Х	Т					
7th	Cottonwood				Х	Т					
7th	Dogwood				Х	Т					
6th	Harrison		Х			Т					
6th	Gore		Х			Т					
6th	Tyler		Х			Т					
6th	Polk				Х	Т					
4th	Polk		Х			Т					
2nd	Polk		Х			4Leg					
2nd	Birch		Х			Т					

	District 4									
[	Direction		% Intersection	on in Distric	t					
N/S	E/W	25%	50%	75%	100%	Type of Intersection				
20th	Jefferson	Х				Т				
20th	Monroe		Х			Т				
20th	Colonial		Х			Т				
20th	Jackson	Х				Т				
18th	Jefferson		Х			Т				
17th	I		Х			Т				
17th	D	Х				4Leg				
17th	Jefferson		Х			4Leg				
17th	Jackson				Х	4Leg				
17th	Vt		Х			Т				
17th	Van Buren		Х			Т				
17th	Harrison		Х			Т				
17th	Polk		Х			Т				
16th	Jefferson		Х			Т				
16th	Madison				Х	Т				
16th	Monroe				Х	Т				
16th	Jackson				Х	Т				
16th	Tyler				Х	Т				
16th	Polk				Х	4Leg				
16th	Birch				Х	Т				
15th	I				Х	Т				
Aspen	Polk				Х	Т				
14th	Tyler				Х	Т				
14th	Polk				Х	4Leg				
13th	К		Х			4Leg				
13th	J		Х			4Leg				
13th	I		Х			4Leg				
13th	Н				Х	4Leg				
13th	So. Yucca				Х	Т				
13th	No. Yucca				Х	Т				
13th	D					Т				
13th	Jefferson				Х	Т				
13th	Madison				X	4Leg				
13th	Monroe				Х	4Leg				
13th	Taylor				x	Т				
13th	Jackson				x	4Leg				
13th	Gore		Х			Т				
13th	Polk				Х	Т				
13th	Aspen				x	Т				
13th	Birch				Х	Т				
13th	Cottonwood				Х	Т				
13th	Dogwood				X	Т				
12th	Birch				X	Т				
11th	Н	Х				4Leg				

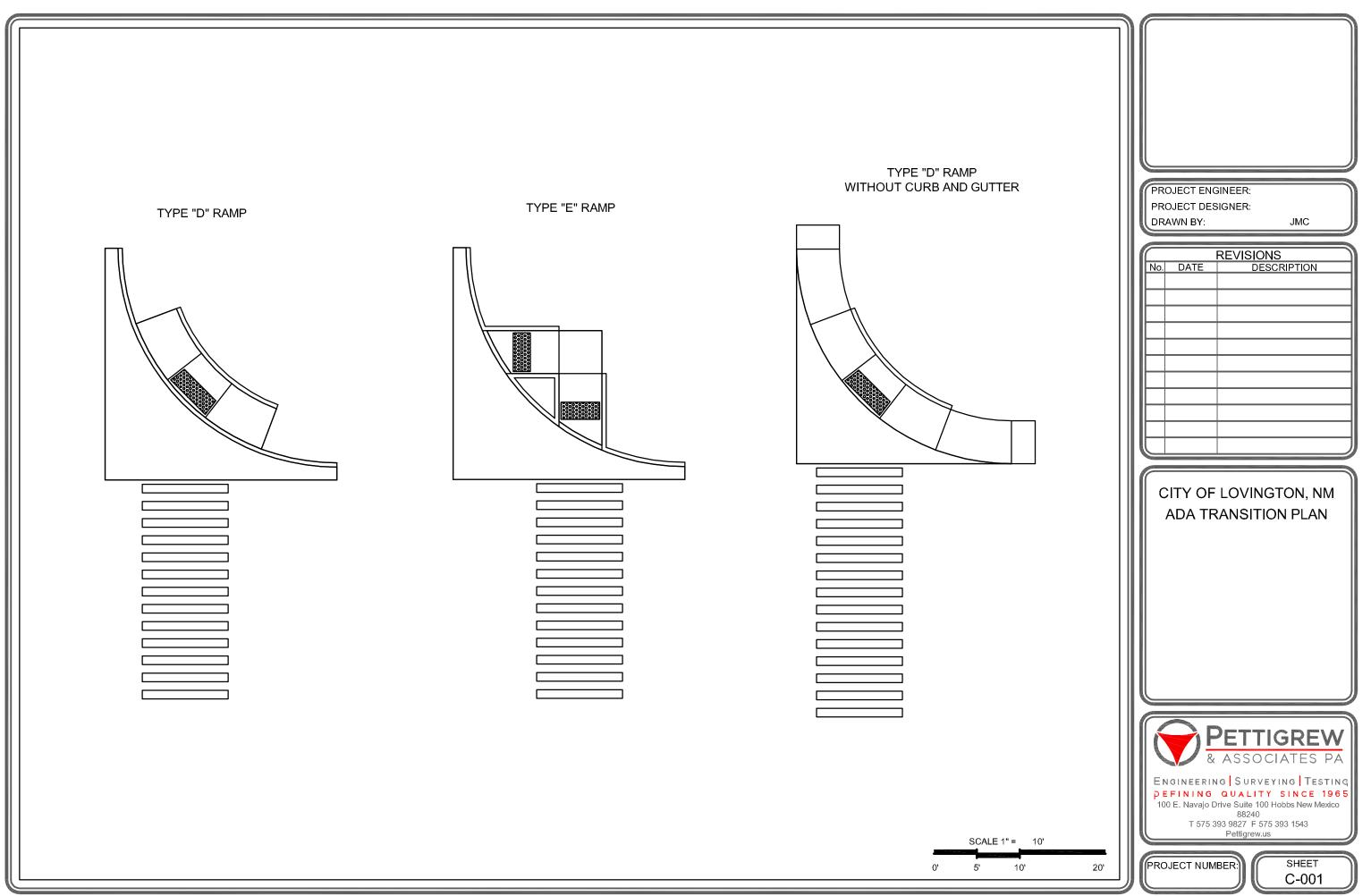
	District 4									
C	Direction									
N/S	E/W	25%	50%	75%	100%	Type of Intersection				
11th	F		Х			Т				
11th	D			Х		Т				
11th	Jefferson			Х		4Leg				
11th	Madison		Х			4Leg				
11th	Monroe		Х			4Leg				
11th	Taylor		Х			4Leg				
11th	Jackson		Х			4Leg				
11th	Van Buren		Х			4Leg				
11th	Harrison		Х			4Leg				
11th	Gore		Х			4Leg				
11th	Tyler		Х			4Leg				
11th	Polk		Х			4Leg				
11th	Aspen		Х			4Leg				
9th	D	Х				4Leg				
9th	С		Х			Т				
9th	В		Х			Т				
9th	Jefferson	Х				4Leg				
9th	Polk	Х	Х			4Leg				
9th	Aspen		Х			4Leg				
9th	Birch		Х			4Leg				

			District 5			
Direction % of Intersection in District						
N/S	E/W	25%	50%	75%	100%	Type of Intersection
17th	Clayton		Х			Т
17th	L		Х			T
16th	M				Х	Т
13th	N				Х	4Leg
13th	M				Х	4Leg
13th	Clayton				Х	4Leg
13th	L				Х	4Leg
13th	К				Х	Т
Carter	Q				Х	Т
Q	Carter				Х	Т
Р	0				Х	Т
0	Р				Х	Т
9th	Brian Urlacher		Х			Т
9th	Carter				Х	Т
9th	Р				Х	Т
9th	M				Х	Т
9th	К				Х	4Leg
7th	К		Х			T
6th	Brian Urlacher		Х			Т
6th	Q				Х	Т
6th	Р				Х	Т
6th	0				Х	Т
6th	N				Х	Т
6th	Clayton				Х	Т
6th	K		Х			4Leg
5th	N				Х	T
5th	M				Х	Т
5th	Clayton				Х	4Leg
5th	L L				Х	Т
5th	К		Х			Т
4th	Brian Urlacher		Х			Т
4th	Q				Х	4Leg
4th	P				X	4Leg
4th	0				X	4Leg
4th	N				X	T
3rd	N				X	T
3rd	M				X	4Leg
3rd	Clayton				X	4Leg
3rd	L				X	4Leg
3rd	К		Х			4Leg
2nd	Brian Urlacher		X			T
2nd 2nd	Q				Х	4Leg
2nd 2nd	P I				X	T
2nd 2nd	0				X	4Leg
2nd 2nd	N N				X	4Leg

			District 5				
Dir	ection	%	of Intersect				
N/S	E/W	25%	50%	75%	100%	Type of Intersection	
2nd	М				Х	4Leg	
2nd	Clayton				Х	Т	
2nd	L		Х			4Leg	
2nd	К		Х			4Leg	
1st	Q				Х	Т	
1st	0				Х	4Leg	
1st	N				Х	4Leg	
1st	М				Х	4Leg	
1st	L				Х	4Leg	
1st	К				Х	4Leg	
Mcalister	Brian Urlacher		Х			Т	
Mcalister	Q				Х	Т	
Mcalister	Main				Х	Т	
Main	Gilmore		Х			Т	
Main	Simpson				Х	Т	
Main	Love				Х	Т	
Main	R				Х	4Leg	
Main	Р				Х	Т	
Main	0				Х	4Leg	
Main	N				Х	4Leg	
Main	М				Х	4Leg	
Main	L				Х	4Leg	
Main	К				Х	4Leg	
Love	Р				Х	4Leg	
Love	0				Х	4Leg	
Love	Ν				Х	4Leg	
Love	М				Х	4Leg	
Love	L				Х	4Leg	
Love	К		Х			4Leg	
Dencoe	Main				Х	Т	
Dencoe	Love				Х	4Leg	
Commercial	Main				Х	Т	
Commercial	R				Х	4Leg	
Commercial	К		Х			4Leg	
Industrial	R	Х				4Leg	
Industrial	К	Х				4Leg	

Appendix E

#### **Ramp Construction Estimates**



C:\Users\JonathanCarey\Desktop\ADA Ramp Estimate.dwg 6/22/2015 11:20 AM

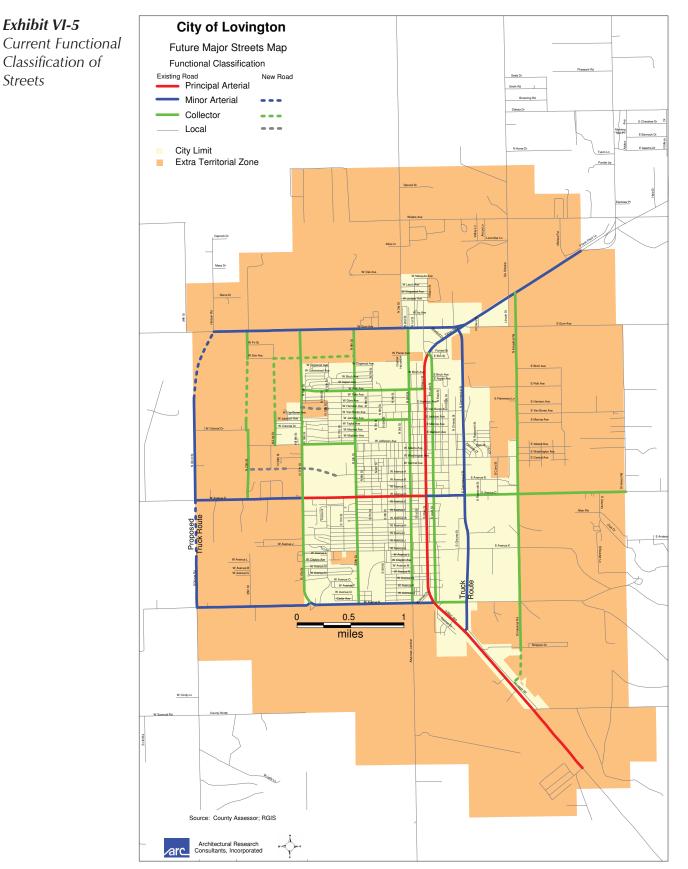
#### **Engineer's Estimate**

ngineer's Estimate	Date: June 22, 2015 Prepared By: Jonathan Carey, EI					
Type "D" Ramp						
ITEM	ITEM DESCRIPTION	UNIT	UNIT PRICE	USE QUANTITY	AMOUNT TO DATE	
1 TYPE "D" HANDICAP RAMP		EACH	\$3,150.00	1	\$3,150.00	
	ING SURFACE COMPLETE IN PLACE	SQ. FT.	\$35.00	11	\$385.0	
<b>3</b> 6" CONCRETE FILLET	WITH REBAR COMPLETE IN PLACE	SQ. YD.	\$78.00	25	\$1,950.0	
4 HOT THERMOPLASTI	C PAVEMENT MARKINGS 12"	LIN. FT.	\$15.00	130	\$1,950.0	
5 6" x 24" CURB AND G	UTTER, COMPLETE IN PLACE	LIN. FT.	\$19.00	40	\$760.0	
Estimated Cost of In	nprovements- Sub-total Base Bid				\$8,195.0	
Subtotal					\$8,195.00	
New Mexico Gross R	ecceipts Tax (6.8125%)				\$558.28	
Total Estimated Cost	for Type "D" Ramp				\$8,753.28	
Type "E" Ramp						
ITEM	ITEM DESCRIPTION	UNIT	UNIT PRICE	USE QUANTITY	AMOUNT TO DATE	
1 TYPE "E" HANDICAP	RAMP	EACH	\$2,800.00	1	\$2,800.0	
2 DETECTABLE WARN	ING SURFACE COMPLETE IN PLACE	SQ. FT.	\$35.00	18	\$630.0	
<b>3</b> 6" CONCRETE FILLET	WITH REBAR COMPLETE IN PLACE	SQ. YD.	\$78.00	25	\$1,950.0	
	C PAVEMENT MARKINGS 12"	LIN. FT.	\$15.00	130	\$1,950.0	
5 6" x 24" CURB AND GUTTER, COMPLETE IN PLACE		LIN. FT.	\$19.00	40	\$760.0	
Estimated Cost of In	nprovements- Sub-total Base Bid				\$8,090.00	
Subtotal					\$8,090.00	
New Mexico Gross R	eccipts Tax (6.8125%)				\$551.13	
Total Estimated Cost	for Type "E" Ramp				\$8,641.13	
Type "D" Ramp - Without C				USE	AMOUNT TO	
ITEM	ITEM DESCRIPTION	UNIT	UNIT PRICE	QUANTITY	DATE	
1 TYPE "D" HANDICAP	RAMP	EACH	\$3,150.00	1	\$3,150.0	
	ING SURFACE COMPLETE IN PLACE	SQ. FT.	\$35.00	11	\$385.0	
	WITH REBAR COMPLETE IN PLACE	SQ. YD.	\$78.00	15	\$1,170.0	
4 HOT THERMOPLASTI 5 4" SIDEWALK COMPL	LIN. FT. SQ. YD.	\$15.00 \$70.00	150 13	\$2,250.0 \$910.0		
	nprovements- Sub-total Base Bid				\$7,865.00	
Subtotal					\$7 965 M	
	eceipts Tax (6.8125%)				\$7,865.00 \$535.80	
Total Estimated Cost	for Type "D" Ramp Without Curb & Gutter				\$8,400.80	

### Appendix F

## Roadway Classification and Project Map

streets and roadways designated as U.S. highway and state highways. The City of Lovington owns and maintains all other streets.



City of Lovington Comprehensive Plan Update — Transportation Element Final - February 2015

Exhibit VI-5

Streets

# **Project Map by Priority**

High - State Managed



Medium - Local Roadway

Low - State Managed

High - Local Roadway

Low - Local Roadway

